

Report on Preliminary Site Investigation (Contamination)

> Inner West Phase 2A LEP 616-618 Parramatta Road, Croydon

> > Prepared for Inner West Council

Project 200501.00

June 2021







#### **Document History**

#### Document details

Project No.	200501.00	Document No.	R.007.Rev0	
Document title	Report on Prelimi	Report on Preliminary Site Investigation		
	Inner West Phase 2A LEP			
Site address	616-618 Parramatta Road, Croydon			
Report prepared for	Inner West Council			
File name	200501.00.R.007.Rev0			

#### Document status and review

Status	Prepared by	Reviewed by	Date issued
Draft A	Wen-Fei Yuan	Paul Gorman	19 March 2021
Revision 0	Wen-Fei Yuan	Paul Gorman	08 June 2021

#### Distribution of copies

Status	Electronic	Paper	Issued to
Draft A	1	-	Alan Chen , Inner West Council
Revision 0	1	-	Alan Chen , Inner West Council

The undersigned, on behalf of Douglas Partners Pty Ltd, confirm that this document and all attached drawings, logs and test results have been checked and reviewed for errors, omissions and inaccuracies.

	Signature	Date
Author	Wen-fei yuan	08 June 2021
Reviewer	P. Sorman	08 June 2021



Douglas Partners Pty Ltd ABN 75 053 980 117 www.douglaspartners.com.au 96 Hermitage Road West Ryde NSW 2114 PO Box 472 West Ryde NSW 1685 Phone (02) 9809 0666



#### **Table of Contents**

		Pag	je		
1.	Introd	duction	.1		
2.					
3.	•	nformation			
4.		onmental Setting			
₹.	4.1	Topography			
	4.2	Site Geology			
	4.3	Acid Sulphate Soils and Salinity			
	4.4	Surface Water and Groundwater			
5.	Site I	History	.5		
	5.1	Title Deeds	.5		
	5.2	Historical Aerial Photography	8.		
	5.3	Public Registers and Planning Records	9		
	5.4	Other Sources1	1		
	5.5	Site History Integrity Assessment	2		
	5.6	Summary of Site History1	2		
6.	5. Site Walkover1				
	616 Parramatta Road				
	618 F	Parramatta Road1	3		
7.	Prelir	ninary Conceptual Site Model1	3		
8.	Risk	Rating1	6		
9.	Conc	lusions and Recommendations1	7		
10.	Refe	rences1	8		
11.	Limita	ations1	8		
Appe	endix A	: Site Drawing			
Appe	endix B	: Notes About this Report			
Appe	endix C	: Historical Title Deeds			
Appendix D: Historical Aerial Photographs		: Historical Aerial Photographs			
Appe	Appendix E: Planning Records and Public Registers Search Results				
Appe	endix F	: Site Photographs			
Appe	endix G	: Risk Matrix			



#### **Executive Summary**

This report presents the results of a Preliminary Site Investigation (Contamination) (PSI) at 616-618 Parramatta Road, Croydon (the site). The PSI was undertaken to assist a planning proposal for rezoning of sites that may introduce sensitive land uses including residential, educational, recreational, childcare or a hospital.

The investigation included a desktop review of site history and environs, a site walkover from publicly accessible areas, and development of a conceptual site model.

At the time of preparing this report the site was occupied by two sales offices / shops and associated amenities at the front and garages at the rear. The reviewed site history sources indicate that the site was occupied by retail shops / sales offices since prior to 1930. The garages at the rear were likely constructed between 1998 and 2002. The surrounding land use appears to have been commercial and residential since at least 1930, with an increase in commercial and residential land uses since the 1960s.

Potential sources of contamination identified from the site history information reviewed herein and the site walkover include: contaminated fill, hazardous building materials from the current and former site buildings, current and former commercial site uses, and nearby commercial land uses.

Based on the review of results of this PSI, and in accordance with the process outlined in Appendix G, the site has been assigned a contamination risk rating of 9, corresponding to a medium risk.

On the basis of the results of this PSI, the following is recommended:

- Limited Contamination Investigation A limited contamination investigation with intrusive soil
  and groundwater sampling to evaluate the potential contamination status of the site including
  potential migration of contaminated groundwater from nearby commercial sites and assess the
  site's suitability (from a contamination standpoint) for a sensitive land use. In addition, the
  investigation should provide recommendations on the need for any further targeted investigation(s)
  and / or site remediation if deemed necessary; and
- Hazardous Building Materials Survey A hazardous building materials (HBM) survey should be
  undertaken for the existing building on site, prior to demolition. Hazardous building materials must
  be appropriately managed prior to demolition or refurbishment. Once completed (if warranted), an
  occupational hygienist must confirm that all hazardous materials have been removed (including a
  clearance of the site surface post completion of demolition).

Subject to the implementation of the recommendations outlined above, and subsequent contamination management and / or remediation as deemed necessary on the basis of those investigations, it is considered that the site can be made suitable for the proposed rezoning.



# Report on Preliminary Site Investigation (Contamination) Inner West Phase 2A LEP 616-618 Parramatta Road, Croydon

#### 1. Introduction

Douglas Partners Pty Ltd (DP) has been engaged by Inner West Council (Council) to complete this Preliminary Site Investigation (Contamination) (PSI) at 616-618 Parramatta Road, Croydon (the site). The site is shown on Drawing 1, Appendix A.

The investigation was undertaken in accordance with DP's proposal P200501.00 dated 5 February 2021.

Council is preparing a planning proposal to amend the draft Inner West LEP for the Parramatta Road Corridor Urban Transformation Strategy (PRCUTS) area. The PRCUTS is given statutory weight by a Ministerial Direction under section 9.1(2) of the *Environmental Planning and Assessment Act* 1979.

Ministerial Direction 2.6 (Remediation of Contaminated Land) requires Council to consider the findings of a PSI where the planning proposal it is preparing may introduce sensitive land uses including residential, educational, recreational, childcare or a hospital on certain sites. As this site has been nominated by Council for rezoning to a sensitive land use, the current PSI is required to address Ministerial Direction 2.6.

The objectives of the PSI are to:

- Address Ministerial Direction 2.6 (Remediation of Contaminated Land);
- Based on site history searches and a brief inspection from publicly accessible areas, identify
  potential sources of contamination on the site;
- Assess potential contamination risks that may preclude rezoning of the site;
- Nominate a contamination risk rating for the site; and
- Comment on the need for further detailed investigation where contamination may be present.

This report must be read in conjunction with all appendices including the notes provided in Appendix B.

The following key guidelines were consulted in the preparation of this report:

- NEPC National Environment Protection (Assessment of Site Contamination) Measure 1999 (as amended 2013) [NEPM] (NEPC, 2013); and
- NSW EPA Guidelines for Consultants Reporting on Contaminated Land (NSW EPA, 2020).



#### 2. Scope of Works

The scope of work for the PSI comprised the following:

- Review of site / history information, provided to DP by Council:
  - o Section 10.7 (2&5) Planning Certificates; and
  - o Council records pertinent to potential contamination issues.
- Review of the following site history and environs information / records, obtained by DP:
  - o Regional geological, soil and hydrogeological mapping;
  - o Acid sulphate soil and salinity risk maps;
  - o Registered groundwater bores for the site and surrounding properties;
  - o Historical title deeds;
  - o Historical aerial photographs;
  - o NSW EPA databases held under the *Contaminated Land Management* (CLM) and *Protection* of the Environment Operations (POEO) Acts for the site and surrounding properties; and
  - o SafeWork NSW records of dangerous goods licences registered to the site [not available at the time of reporting].
- A site walkover from publicly accessible areas only to identify current land uses, signs of historical uses, hydrogeological features (i.e., streams, dams, water wells, catchments and drainage), presence of fill, waste disposal practices, etc.;
- Based on the above information, identification of potential sources of contamination (areas of environmental concern - AEC) and contaminants of potential concern (CoPCs) at the site;
- Preparation of a Conceptual Site Model (CSM) for the site;
- Nominate a contamination risk rating for the site; and
- Provision of this draft PSI report for submission to the Council for comment.

#### 3. Site Information

Site Address	616-618 Parramatta Road, Croydon
Legal Description	616 Parramatta Road: Lot D, Deposited Plan (D.P.) 23631; and
	618 Parramatta Road: Lot C, Deposited Plan (D.P.) 23631.
Area	510 m <sup>2</sup>
Zoning	Zone B6 Enterprise Corridor (current)
Local Council Area	Inner West Council



Current Use	616 Parramatta Road: The shop / sales office is currently vacant. The premises frontage is a former sales office for building supplies. The rear of the premises is a garage used for storage of miscellaneous goods or cars.  618 Parramatta Road: The shop / sales office is currently used for roofing services. The rear of the premises is a garage used for storage of miscellaneous goods or cars.	
Surrounding Uses	North-west - Used car dealership  North-east - Parramatta Road then commercial  South-west - unnamed laneway then low-density residential  South-east - Commercial / retail (shops associated with building contractors and equipment supplies) and Croydon Road	

Please refer to Drawing 1 in Apppendix A for site locality and boundary.

#### 4. Environmental Setting

#### 4.1 Topography

Regional topography gently slopes downwards towards the south-east.

Site topography slopes towards to south-east, sitting at an approximate level of between 10 m and 11 m relative to Australian Height Datum (AHD).

#### 4.2 Site Geology

The Sydney 1:100,000 Soils Landscape Sheet indicates that the site is underlain by Gymea erosional soils. The Gymea soils landscape group comprises shallow to moderately deep yellow earths and earthy sands on crests and inside of benches, shallow siliceous sands on leading edges of benches, localised gleyed podzolic soils and yellow podzolic sands on shale lenses, and shallow to moderately deep siliceous sands and leached sands along drainage lines.

The Sydney 1:100,000 Geology Sheet indicates that the site is on the border between Ashfield Shale and Hawkesbury Sandstone. Ashfield Shale comprises black to dark-grey shale and laminite. Hawkesbury Sandstone comprises medium to coarse grained quartz sandstone with very minor shale and laminite lenses.



#### 4.3 Acid Sulphate Soils and Salinity

Published acid sulphate soils (ASS) risk mapping indicates that the site has an extremely low probability of having ASS.

There are no mapped areas of ASS occurrence within 500 m of the site.

Published salinity risk mapping indicates that the site is not mapped for salinity hazard.

#### 4.4 Surface Water and Groundwater

The closest watercourse to the site is Iron Cove Creek, located 220 m south (down gradient) of the site. With respect to surface water, given the highly urbanised nature of the area, most surface water is anticipated to be collected by the local stormwater network.

A search of the publicly available registered groundwater bore database indicated that there are four registered groundwater bores within 1 km of the site. The groundwater bores are summarised in Table 1.

Table 1: Summary of Available Information from Nearby Registered Groundwater Bores

Bore ID Authorised Purpose	Location Relative to Site	Final Depth (m)	Standing Water Level (m bgl)
GW112144 Monitoring Bore	230 m south-east (down gradient)	57.10	Not reported
GW112143 Monitoring Bore	230 m north-west (up gradient)	67.16	Not reported
GW112142 Monitoring Bore	815 m north-west (up gradient)	76.10	Not reported
GW112145 Monitoring Bore	1 km east (down-gradient)	29.75	Not reported

Based on the regional topography and the inferred flow direction of nearby water courses, the anticipated flow direction of groundwater beneath the site is to the south, towards Iron Cove Creek, the likely receiving surface water body for the groundwater flow path. Iron Cove Creek is a stormwater channel that ultimately flows into the Parramatta River.

Given the local geology (i.e., Ashfield Shale and Hawkesbury Sandstone), the groundwater in the fractured rock beneath the site could be relatively fresh or saline with very low yield. Accordingly, it is considered unlikely that there are significant potential beneficial uses of the groundwater. Furthermore, the search of the groundwater bore database found no domestic, recreational or irrigational bores within 1 km of the site, and the use of the groundwater for these purposes in the vicinity of the site is considered unlikely given the urban setting.



#### 5. Site History

#### 5.1 Title Deeds

A historical title deeds search was used to obtain ownership and occupancy information including company names and the occupations of individuals. The title information can assist in the identification of previous land uses by the company names or the site owners and can, therefore, assist in establishing whether there were potentially contaminating activities occurring at the site. A summary of the title deeds and possible land uses (with reference to the aerial photographs and other historical searches) is presented in Tables 2-3 and should be reviewed in conjunction with Figure 1 below.



Figure 1 - Cadastral Plan



Table 2: Historical Title Deeds - Lot C, D.P. 23631

Date of Acquisition and term held	Registered Proprietor(s) & Occupations where available	Reference to Title at Acquisition and sale
26.02.1930 (1930 to 1948)	Walter James (Gentleman)	Residential
28.10.1948 (1948 to 1959)	James Robert Gow Prattis (Chemist)	Residential / Pharmacy
05.08.1959 (1959 to 1976)	John Glennan Cunneen (Chemist)	Residential / Pharmacy
12.10.1976 (1976 to 1976)	Lola Joan Cunneen (Widow) (Transmission Application not investigated)	Residential
23.11.1976 (1976 to 1977)	Robert Allan Oliver (Newsagent) Robin Elizabeth Helene Oliver (Married Woman)	Residential / Newsagency
11.10.1977 (1977 to 1988)	Sung Yiet Ming (Shopkeeper)	Retail shop
27.04.1988 (1988 to 2000)	Margaret Sung	Retail shop
17.11.2000 (2000 to 2004)	Thong Dong Ngo Li Xin Ni	Retail shop
15.12.2004 (2004 to date)	# En Zhi Zhou	Retail shop including office associated with building contractor

#### Notes:

# Denotes current registered proprietor

#### Leases, excluding premises: -

- 17.10.1985 to Graham Neville Bruin & Alice Bruin expires 17.10.1985.
- Various leases were found from 07.09.1990 that have since expired, not investigated.

#### Easements: -

- 03.10.1951 (F 577802) Cross Easements for support
- 01.09.1953 (F 929332) Right of Carriageway
- 05.08.1956 (H 288540) Cross Easements for support



Table 3: Historical Title Deeds - Lot D, D.P. 23631

Date of Acquisition and term held	Registered Proprietor(s) & Occupations where available	Reference to Title at Acquisition and sale
26.02.1930 (1930 to 1948)	Walter James (Gentleman)	Residential
28.10.1948 (1948 to 1974)	James Robert Gow Prattis (Chemist)	Residential / Pharmacy
17.05.1976 (1976 to 1987)	Reginald Sidney Laming (Motor Trader)	Sales office associated with car dealership
23.04.1987 (1987 to 1988)	Robert Alesso Rosa Alesso	Retail shops
09.03.1988 (1988 to 1988)	Chi Cheng Lu Kay Low	Retail shops
12.04.1988 (1988 to 1991)	Nam San Thng	Retail shops
03.12.1991 (1991 to 1997)	Cho Tak Wu Wai Yi Lo	Retail shops
25.08.1997 (1997 to 1998)	Evelyn Tsui Hoon Tan Thomas Kwok Yin Lee	Retail shops
16.04.1998 (2998 to 2013)	Christos Koukoutas	Retail shops
05.08.2013 (2013 to 2016)	St Peters Developments Pty Ltd	Retail shops
04.03.2016 (2016 to 2017)	Antoine Rachwan Lina Rashwan	Retail shops
28.11.2017 (2017 to date)	# Habib Lahood	Retail shops (potentially vacant)

#### Notes:

# Denotes current registered proprietor

Leases, excluding premises: - NIL

#### Easements: -

- 03.10.1951 (F 577802) Right of Carriageway
- 01.09.1953 (F 929332) Right of Carriageway
- 05.08.1956 (H 288540) Cross Easements for support



#### 5.2 Historical Aerial Photography

Several historical aerial photographs were obtained from public databases as means of assessing site and surrounding features in the past. Extracts of the aerial photographs are included in Appendix D. A summary of key features observed for the site and surrounding land is presented in Table 4 and should be reviewed in conjunction with Figure 1.

**Table 4: Summary of Historical Aerial Photographs** 

Year	Site	Surrounding Land Use
1930	Buildings / development are visible in the front portion of the site with possibly sheds at rear, however, the low-resolution of 1930 aerial photograph precluded any detailed site observations.	The surrounding land appears to be largely developed with residential and commercial (retail) buildings; however, the quality of the photo is poor. Review of historical title deeds indicated the neighbouring properties could be possibly associated with pharmacy, grocery store and/or small warehouse storage-related businesses.
		A few vacant lots were present in the vicinity of the site.
		Major roads surrounded the site (including Parramatta Road to the north) in an orientation consistent with their current layout.
1951	The existing shop frontage is already visible in the 1951 aerial photograph. The central portion of the site appears to be vacant at the time with possibly a small shed / garage / awning structure at the rear of the site.	The land to the north-west and south-east of the site appears to have a commercial use (possibly associated with car yards, pharmacy, grocery store and / or small warehouse storage-related businesses), whilst commercial uses are also evident to the north-west of the site.
		Additional residential or small commercial buildings were constructed north-east of the site (across Parramatta Road).
1961	No significant changes to the site were observed when compared with the 1951 aerial	Several residential properties located along Parramatta Road to the north-east of the site had been demolished and developed into car dealerships.
	photograph. Low photograph resolution precluded any detailed site observations in the 1971 aerial photograph.	A significant increase in the number of car dealerships was observed along Parramatta Road and to the rear of the dealerships were warehouse-style buildings possibly associated with car showrooms and services.



Year	Site	Surrounding Land Use
1965		No significant changes to the surrounding land use were observed when compared with the 1961 aerial photograph.
1971		No significant changes to the surrounding land use were observed when compared with the 1965 aerial photograph.
1978		No significant changes to the surrounding land use were observed when compared with the 1971 aerial photograph.
1986	No significant changes to the site apart from several parked cars visible at the rear of Lot D, possibly associated with the adjacent car yard.	Most of the commercial / industrial buildings at the neighbouring property approximately 130 m south-east of the site were demolished.
1994	Temporary storage of cars at rear of Lot D is no longer visible. There appear to be no significant changes to the site when compared	The large commercial / industrial building approximately 220 m south-east of the site was demolished.
1998	with the previous aerial photographs.	A commercial building and possible service station, consistent with the current BP and commercial buildings, were constructed on the property 130 m south-east of the site.
		Several high-density residential buildings were constructed at the property approximately 110 m south-east of the site.
2002	A new garage and an adjoining awning can be seen at rear of the site.	Two apartment buildings were constructed adjacent to the south-west site boundary.
2011	The overall layout of the site appears to be consistent with the current site layout.	A new commercial building was constructed approximately 140 m north-east of the site, consistent with the current Audi car dealership layout.

#### 5.3 Public Registers and Planning Records

EPA Notices available under Section 58 of the Contaminated Lands Management Act (CLM Act); and The results of a search of the public database of records of contaminated sites under Section 58 of the *Contaminated Land Management Act* 1997 (CLM Act) and sites notified to EPA under Section 60 of the CLM Act indicated that the site was not listed as a contaminated site notified to the EPA.



Sites notified to EPA under Section 60 of the CLM Act	Three properties notified as contaminated were located within a 2 km buffer zone of the site, all of which have been contaminated through use as automobile service stations:				
	BP Ashfield Service Station [approx. 180 m south-east];				
[accessed 26/02/2021]	Caltex Croydon Service Station [approx. 1.98 km south-west]; and				
	7-Eleven Five Dock Service Station [approx. 1.02 km north-east].				
	Regulation under the CLM Act is not required for the three properties listed above.				
EPA Licences	The results of a search of the public database of records of environmental protection licenses under Section 308 of the <i>Protection</i>				
[accessed 26/02/2021]	of the Environment Operations Act 1997 (POEO Act) indicated that there are no current Environment Protection Licences issued to the site or any properties within a 1 km buffer zone of the site.				
SafeWork NSW	SafeWork NSW records were not available at the time of reporting.				
Planning Certificate [dated 14 February 2021]	The certificate states that, as prescribed by Section 59 (2) of the Contaminated Land Management Act 1997, the land to which the certificate relates is not:				
	Declared to be significantly contaminated land;				
	Subject to a management order;				
	Subject of an approved voluntary management proposal;				
	Subject of an ongoing maintenance order; or				
	Subject to a site audit statement.				
	The certificate states that 'Council has adopted a policy which may restrict the development of the land if the potential for the risk of land contamination exists'.				
	The certificate states that the land is not affected by a policy adopted by the Council or another public authority that restricts development of the land because of the likelihood of ASS.				
	A copy of the planning certificates is included in Appendix E.				



#### Council Records

Council records were received on 15 March 2021 via email composed by the Strategic Planner, Alan Qi Chen of Inner West Council. Review of relevant council records is summarised below:

**Premises 616 Parramatta Road:** The site owner at the time, Robert Allan and Robin Elizabeth Oliver, was granted approval from the Council<sup>1</sup> to use the premises as a newsagency in 1975.

**Premises 618 Parramatta Road:** The site owner at the time, Douglas Trevor Berryman, was granted approval from the Council<sup>1</sup> to use the premises as a buying / selling of antiques and second-hand goods store in 1975.

**Premises 618 Parramatta Road:** The site owner at the time, Dix Gardner Pty Ltd, was granted approval from the Council<sup>1</sup> for commercial development (offices) and commercial fit out (offices).

#### 5.4 Other Sources

A search of publicly available google maps for the area located two potentially contaminating operating activities within a 550 km buffer zone of the site which did not have EPA notices or licences:

- Haberfield Speedway Service Station (380 m south-east); and
- Quality Dry Cleaners Five Dock (570 m north-east).

Given the distance of these activities from the site, they are not considered as potential contamination sources to the site.

Real estate websites<sup>2</sup> revealed the interior of the site. Photographs of premises 616 showed a typical sales office shop front with a reception area. The office / shop and associated amenities kitchens and bathrooms of premises 618 appeared to have been renovated, and an enclosed carport is visible at rear of the premises. Given the age of site buildings (possibly constructed prior to 1930) and the interior photographs obtained from the real estate websites, asbestos-containing building material is likely to be present on site.

-

<sup>&</sup>lt;sup>1</sup> The Council of the Municipality of Ashfield (now Inner West Council)

<sup>&</sup>lt;sup>2</sup>https://www.raywhite.com/nsw/croydon/1443340/?lang=en; and

<sup>&</sup>lt;sup>2</sup>https://www.johnhill.com.au/property-medical-consulting-rooms--office-showroom--retail-shopping- centres-petrol-stations-nsw-croydon-42641101447



#### 5.5 Site History Integrity Assessment

The information used to establish the history of the site was sourced from reputable and reliable reference documents, many of which were official records held by Government departments / agencies. The databases maintained by various Government agencies potentially can contain high quality information, but some of these do not contain any data at all.

Aerial photographs provide high quality information that is generally independent of memory or documentation. They are only available at intervals of several years, so some gaps exist in the information from this source. The observed site features are open to different interpretations and can be affected by the time of day and / or year at which they were taken, as well as specific events, such as flooding. Care has been taken to consider different possible interpretations of aerial photographs and to consider them in conjunction with other lines of evidence.

#### 5.6 Summary of Site History

The aerial photographs suggest that the site had been developed (retail shops / sales office) since at least 1930, if not earlier. Records indicated approval was granted by the Council to use premises 616 as a newsagency in 1975; and use premises 618 as an antique store in 1975 and later consent was granted in 2015 (and again in 2020) to develop premises 618 for commercial (offices) purposes.

The site layout has been relatively consistent with the current layout since 2002, with construction of existing garages between 1998 and 2002. The aerial photographs suggest that the site's surrounding land use has been mixed residential and commercial since at least 1930, with an increasingly commercial and residential land use since the 1960's.

Whilst the search of properties with EPA notices and licenses identified several contaminated properties within a 1 km search buffer of the site, none of them were located up-gradient of the site, and their distance from the site suggests a low risk to the site.

#### 6. Site Walkover

A site walkover was undertaken by an environmental engineer on 23 February 2021. The general site topography was consistent with that described in Section 4.1, with the site being gently sloping to the south-east.



At the time of inspection, the following features were noted:

#### 616 Parramatta Road

- The front portion of the premises consists of a shop/sales office currently vacant (Photograph 1).
   The ground is raised (up to 500 mm) and the interior of the shop / sales office is paved with floor tiles; and
- The rear portion of the premises consists of a brick garage with metal / fibre cement sheets (potentially asbestos). The ground is concrete paved and appears to be in good condition viewed from the external area (Photograph 2).

#### 618 Parramatta Road

- The front portion of the premises consists of a shop/sales office currently occupied by roofing services. The ground is raised (up to 500 mm) and the interior of the shop/sales office is paved with floor tiles and carpet (Photograph 3); and
- The rear portion of the premises consists of an enclosed carport constructed of metal. The ground is concrete paved and appears to be in good condition (Photograph 2).

It should be noted that DP site inspection was limited to publicly accessible areas i.e., the peripheral areas of the site. A detailed inspection of the interior of site buildings and / or structures were not accessible to DP at the time of inspection.

The following surrounding site uses were observed:

- North-west Used car dealership, storage of vehicles at rear;
- North-east Parramatta Road then commercial;
- South-west A warehouse for vehicle storage associated with the neighbouring used car yard, unnamed laneway then low-density residential; and
- South-east Commercial / retail (sales office associated with building contractor services and equipment supplies) and Croydon Road.

A creek line (Iron Cove Creek) was observed approximately 220 m south of the site.

#### 7. Preliminary Conceptual Site Model

A Conceptual Site Model (CSM) is a representation of site-related information regarding contamination sources, receptors and exposure pathways between those sources and receptors. The CSM provides the framework for identifying how the site became contaminated and how potential receptors may be exposed to contamination either in the present or the future i.e., it enables an assessment of the potential source - pathway - receptor linkages (complete pathways).



#### Potential Sources (or Areas of Environmental Concern - AEC)

Based on the current preliminary investigation, the following potential sources of contamination and associated contaminants of potential concern (COPC) have been identified.

- **S1 Contaminated fill:** Historical fill (from unknown sources) used to level the site in the past. Potential importation of fill may incorporate ash, clinker, and slag which has been widely used in the inner west suburbs.
  - o CoPC: metals, total recoverable hydrocarbons (TRH), benzene, toluene, ethylbenzene, xylene (BTEX), polycyclic aromatic hydrocarbons (PAH), polychlorinated biphenyls (PCB), organochlorine pesticides (OCP), phenols and asbestos. These are the more common contaminants associated with fill of an unknown source.
- S2 Former and existing buildings / structures: A detailed inspection of the buildings' interior
  was not accessible to DP at the time of inspection. However, based on online sources and given
  the age of the buildings, asbestos-containing material is likely to present in the buildings and/or
  structures.
  - o CoPC: Potential hazardous building materials including lead (in paint), asbestos containing materials (ACM), synthetic mineral fibres ('SMF') and PCB.
- S3 Current and former commercial land uses storage of vehicles was observed in the 1986 aerial photograph at the rear of Lot D possibly associated with the neighbouring car yard.
  - o CoPC: Metals, TRH, BTEX, PAH, phenols and VOC.
- **S4 Nearby commercial land uses** including (but not limited to) car yards, (possibly) mechanical workshops touch up paint shop, and building and construction suppliers/services.
  - o CoPC: Metals, TRH, BTEX, PAH, phenols and VOC.

#### **Potential Receptors**

The following potential human receptors have been identified:

- R1: Current users [commercial];
- R2: Construction and maintenance workers;
- R3: End users [possibly residential, educational, recreational, childcare or hospital]; and
- R4: Adjacent site users [commercial/industrial, residential].

The following potential environmental receptors have been identified:

- R5: Surface water [Iron Cove Creek, freshwater];
- R6: Groundwater; and
- R7: Terrestrial ecology.



#### **Potential Pathways**

The following potential pathways have been identified:

- P1: Ingestion and dermal contact;
- P2: Inhalation of dust and / or vapours;
- P3: Surface water run-off;
- P4: Lateral migration of groundwater providing base flow to water bodies;
- P5: Leaching of contaminants and vertical migration into groundwater; and
- P6: Contact with terrestrial ecology.

#### **Summary of Potentially Complete Exposure Pathways**

A 'source - pathway - receptor' approach has been used to assess the potential risks of harm being caused to human or environmental receptors from contamination sources on or in the vicinity of the site, via exposure pathways (potential complete pathways). The possible pathways between the above sources (S1 to S4) and receptors (R1 to R7) are provided in below.

Table 5: Summary of Potentially Complete Exposure Pathways

Potential Source (AEC) and Contaminants of Concern	Pathway	Receptor	Action Recommended	
S1: Contaminated fill Metals, TRH, BTEX, PAH, OCP, OPP, PCB, phenols, and asbestos.	P1: Ingestion and dermal contact P2: Inhalation of dust and / or vapours	R1: Current site users [commercial]  R2: Construction and maintenance workers  R3: End site users	An intrusive investigation (soil, groundwater and possibly soil vapour) to identify the	
S2: Former and existing buildings /	P2: Inhalation of dust and /	[sensitive land use]  R4: Adjacent site users	of the potential source and / or contaminants	
structures PCB. Metals, TRH, BTEX, PAH, phenols,	etals, TRH,	[commercial/industrial and residential]	associated with each source.	
VOC, asbestos and SMF S3: Current and former	P3: Surface water run-off P4: Lateral migration of groundwater providing	R5: Surface water [Iron Cove Creek]	Conduct a hazardous building materials	
commercial site uses Metals, TRH, BTEX,	base flow to water bodies P4: Lateral migration of	R6: Groundwater	assessment prior to redevelopment	
PAH, phenols and VOC	groundwater providing base flow to water bodies			
	P5: Leaching of contaminants and vertical migration into groundwater			



Potential Source (AEC) and Contaminants of Concern	· 1		Action Recommended
	P6: Contact with terrestrial ecology	R7: Terrestrial ecology	
S4: Nearby commercial land uses  Lead, TRH, BTEX, PAH, phenols and VOC	P5: Leaching of contaminants and vertical migration into groundwater	R1: Current site users [commercial]  R2: Construction and maintenance workers  R3: End site users [sensitive land use]  R6: Groundwater	

#### 8. Risk Rating

The method of assigning a contamination risk rating to the site is included in Appendix G.

The following Table 7 presents the results of the application of the risk matrix (Appendix G) to each identified potential AEC.

Table 7: Application of Risk Matrix

Potential AEC	Probability*	Consequence*	Risk Number*
S1: Fill	3	3	9
S2: On-site structures	3	2	6
S3: Existing and former site uses	2	2	4
S4: Off-site sources	2	4	8
		Site Risk Rating*	9

Note.

<sup>\*</sup>Refer to the risk rating matrix document in Appendix G for reference



#### 9. Conclusions and Recommendations

Based on the available history information the site appears to have been developed into retail shops prior to 1930. The garages at rear which currently occupies the site were likely constructed between 1998 and 2002. The surrounding land use appears to have been commercial and residential since at least 1930, with an increase in commercial and residential land uses since the 1960s.

There were several data gaps identified during the investigation including:

- A detailed inspection of the site including interiors of the buildings and structures were not possible during the walkover due to site access consent issues; and
- SafeWork NSW records pertinent to potential contamination issues at the site were not yet available at the time of reporting.

A site inspection and SafeWork NSW records search should form part of further investigations as recommended below.

Potential sources of contamination identified from the site history information reviewed herein and the site walkover include: contaminated fill, hazardous building materials from the current and former site buildings, current and former commercial site uses, and a nearby commercial land uses.

Based on the review of results of this PSI, and in accordance with the process outlined in Appendix G, the site has been assigned a contamination risk rating of 9, corresponding to a medium risk.

On the basis of the results of this PSI, the following is recommended:

- Limited Contamination Investigation A limited contamination investigation with intrusive soil
  and groundwater sampling to evaluate the potential contamination status of the site including
  potential migration of contaminated groundwater from nearby commercial sites and assess the
  site's suitability (from a contamination standpoint) for a sensitive land use. In addition, the
  investigation should provide recommendations on the need for any further targeted investigation(s)
  and / or site remediation if deemed necessary; and
- Hazardous Building Materials Survey A hazardous building materials (HBM) survey should be
  undertaken for the existing building on site, prior to demolition. Hazardous building materials must
  be appropriately managed prior to demolition or refurbishment. Once completed (if warranted), an
  occupational hygienist must confirm that all hazardous materials have been removed (including a
  clearance of the site surface post completion of demolition).

Subject to the implementation of the recommendations outlined above, and subsequent contamination management and / or remediation as deemed necessary on the basis of those investigations, it is considered that the site can be made suitable for the proposed rezoning.



#### 10. References

NEPC. (2013). *National Environment Protection (Assessment of Site Contamination) Measure 1999 (as amended 2013) [NEPM]*. Australian Government Publishing Services Canberra: National Environment Protection Council.

NSW EPA. (2020). *Guidelines for Consultants Reporting on Contaminated Land.* Contaminated Land Guidelines: NSW Environment Protection Authority.

#### 11. Limitations

Douglas Partners (DP) has prepared this report for this project at 616-618 Parramatta Road, Croydon in accordance with DP's proposal dated 5 February 2021 and acceptance received from Alan Chen dated 9 February 2021. The work was carried out Inner West Consultancy Agreement, Contract No. 95-20. This report is provided for the exclusive use of Inner West Council for this project only and for the purposes as described in the report. It should not be used by or relied upon for other projects or purposes on the same or other site or by a third party. Any party so relying upon this report beyond its exclusive use and purpose as stated above, and without the express written consent of DP, does so entirely at its own risk and without recourse to DP for any loss or damage. In preparing this report DP has necessarily relied upon information provided by the client and/or their agents.

DP's advice is based upon the conditions encountered during this investigation. The accuracy of the advice provided by DP in this report may be affected by undetected variations in ground conditions across the site between and beyond the sampling and/or testing locations. The advice may also be limited by budget constraints imposed by others or by site accessibility.

The assessment of atypical safety hazards arising from this advice is restricted to the environmental components set out in this report and based on known project conditions and stated design advice and assumptions. While some recommendations for safe controls may be provided, detailed 'safety in design' assessment is outside the current scope of this report and requires additional project data and assessment.

This report must be read in conjunction with all of the attached and should be kept in its entirety without separation of individual pages or sections. DP cannot be held responsible for interpretations or conclusions made by others unless they are supported by an expressed statement, interpretation, outcome or conclusion stated in this report.

This report, or sections from this report, should not be used as part of a specification for a project, without review and agreement by DP. This is because this report has been written as advice and opinion rather than instructions for construction.

#### **Douglas Partners Pty Ltd**

## Appendix A

Site Drawing



## Appendix B

Notes About this Report

# About this Report



#### Introduction

These notes have been provided to amplify DP's report in regard to classification methods, field procedures and the comments section. Not all are necessarily relevant to all reports.

DP's reports are based on information gained from limited subsurface excavations and sampling, supplemented by knowledge of local geology and experience. For this reason, they must be regarded as interpretive rather than factual documents, limited to some extent by the scope of information on which they rely.

#### Copyright

This report is the property of Douglas Partners Pty Ltd. The report may only be used for the purpose for which it was commissioned and in accordance with the Conditions of Engagement for the commission supplied at the time of proposal. Unauthorised use of this report in any form whatsoever is prohibited.

#### **Borehole and Test Pit Logs**

The borehole and test pit logs presented in this report are an engineering and/or geological interpretation of the subsurface conditions, and their reliability will depend to some extent on frequency of sampling and the method of drilling or excavation. Ideally, continuous undisturbed sampling or core drilling will provide the most reliable assessment, but this is not always practicable or possible to justify on economic grounds. In any case the boreholes and test pits represent only a very small sample of the total subsurface profile.

Interpretation of the information and its application to design and construction should therefore take into account the spacing of boreholes or pits, the frequency of sampling, and the possibility of other than 'straight line' variations between the test locations.

#### Groundwater

Where groundwater levels are measured in boreholes there are several potential problems, namely:

 In low permeability soils groundwater may enter the hole very slowly or perhaps not at all during the time the hole is left open;

- A localised, perched water table may lead to an erroneous indication of the true water table;
- Water table levels will vary from time to time with seasons or recent weather changes. They may not be the same at the time of construction as are indicated in the report;
- The use of water or mud as a drilling fluid will mask any groundwater inflow. Water has to be blown out of the hole and drilling mud must first be washed out of the hole if water measurements are to be made.

More reliable measurements can be made by installing standpipes which are read at intervals over several days, or perhaps weeks for low permeability soils. Piezometers, sealed in a particular stratum, may be advisable in low permeability soils or where there may be interference from a perched water table.

#### Reports

The report has been prepared by qualified personnel, is based on the information obtained from field and laboratory testing, and has been undertaken to current engineering standards of interpretation and analysis. Where the report has been prepared for a specific design proposal, the information and interpretation may not be relevant if the design proposal is changed. If this happens, DP will be pleased to review the report and the sufficiency of the investigation work.

Every care is taken with the report as it relates to interpretation of subsurface conditions, discussion of geotechnical and environmental aspects, and recommendations or suggestions for design and construction. However, DP cannot always anticipate or assume responsibility for:

- Unexpected variations in ground conditions. The potential for this will depend partly on borehole or pit spacing and sampling frequency;
- Changes in policy or interpretations of policy by statutory authorities; or
- The actions of contractors responding to commercial pressures.

If these occur, DP will be pleased to assist with investigations or advice to resolve the matter.

### About this Report

#### **Site Anomalies**

In the event that conditions encountered on site during construction appear to vary from those which were expected from the information contained in the report, DP requests that it be immediately notified. Most problems are much more readily resolved when conditions are exposed rather than at some later stage, well after the event.

#### **Information for Contractual Purposes**

Where information obtained from this report is provided for tendering purposes, it is recommended that all information, including the written report and discussion, be made available. In circumstances where the discussion or comments section is not relevant to the contractual situation, it may be appropriate to prepare a specially edited document. DP would be pleased to assist in this regard and/or to make additional report copies available for contract purposes at a nominal charge.

#### **Site Inspection**

The company will always be pleased to provide engineering inspection services for geotechnical and environmental aspects of work to which this report is related. This could range from a site visit to confirm that conditions exposed are as expected, to full time engineering presence on site.

# Appendix C

**Historical Title Deeds** 



#### Cadastral Records Enquiry Report: Lot 1 DP 743076

 Locality : CROYDON
 Parish : CONCORD

 LGA : INNER WEST
 County : CUMBERLAND

7788795 692 58 1069 807148°D DH62 ٠ <del>- کړي</del> ، Φ DP 97785 D# 45/63/7 DR 32300 59 33 0 64 HARRABROOKAVE DP 137045 5 \$ DP 4995 კ ~DP 34462 5 450-DP 309995 AD 105566022 DP 309455 DP 656107 68 OP 67 08 17051 8 65 0 DP 1/0692 ORTANS DP 323270 N 8 Op. 455623 ©P 335524 106717701 70 DA 325356A 4 %0,  $\mathcal{C}$ DP 437222 ∕7;₃ DA 9657/1703 66740620 14 HENLEY MARINE DR SP 55537 SP 2357 15 6000000 ~ 0 Santonard 106781143 DALMARSY DP 965717 DP 394847 2 Dp302023 6 5 CAL SOURCE STATE OF THE SO 770077 OR S COSS OR Books 6p 900 788 Op 167190/ 4 Öp. 766205 WESTST 60 Op 723 803767 2 00 70. 0 8.5 17 25.5 34 Metres

Report Generated 11:44:07 AM, 28 February, 2021 Copyright © Crown in right of New South Wales, 2017 This information is provided as a searching aid only. Whilst every endeavour is made to ensure that current map, plan and titling information is accurately reflected, the Registrar General cannot guarantee the information provided. For ALL ACTIVITY PRIOR TO SEPTEMBER 2002 you must refer to the RGs Charting and Reference Maps

Page 1 of 5

/NSW LRS /Pgs:ALL /Prt:01-Mar /Src:INFOTRACK /Ref:croydon site ERTIFICATE OF TITLE NEW SOUTH WALES ROPERTY ACT, 1900, as amended. Application No.1520



MUST NOT BE REMOVED FROM THE LAND TITLES OFFICE

I certify that the person described in the First Schedule is the registered proprietor of the undermentioned estate in the land within described subject nevertheless to such exceptions encumbrances and interests as are shown in the Second Schedule.

Witness L. Bolliver

Prior Titles Vol.8082 Fols.227,

Registrar General.

#### PLAN SHOWING LOCATION OF LAND

Parramatto Rd.

L103602

ALTERING OR ADDING TO THIS CERTIFICATE OR ANY NOTIFICATION HEREON

CAUTIONED AGAINST

Scale: 30 feet to one inch

ESTATE AND LAND REFERRED TO

Estate in Fee Simple in Lot A in Deposited Plan 23631 in the Municipality of Ashfield Parish of Concord and County of Cumberland being part of Portion 253 granted to John Townson on 1-6-1793.

FIRST SCHEDULE (continued overleaf) MARIO COSTA of Croydon, Storekeaper \_as to an undivided one half sha

VITTORIO COSTA of Haberfield, Shopkes the remaining undivided

as Tenants

SECOND SCHEDULE (continued overleaf) Reservations and conditions, if any, contained in the Crown Grant above referred to.

Right of Carriageway created by Transfer No.F432123 affecting the piece of land designated (1) in the plan hereon.

Cross Easements (Section 181B Conveyancing Act, 1913) created by Transfer No. F432123 affecting the party wall on the common boundary of Lots A and B shown in the plan hereon.

Right of Way created by Transfer No.F577802 appurtenant to the land above described affecting the piece of land designated (2) in the plan hereon.

Registrar General

FIRST SCHEDULE (continued)	7		<u> </u>		n, Gavernment Printer	PSEEEVY [
REGISTERED PROPRIETOR	NATURE	INSTRUMENT NUMBER	DATE	ENTERED	Signature of Registrar-General	1 '
fove Androws and Rova Commoins Andrews as init toward by Tu Andrews			\	-	Roman	
eys Andrews and Faye Germaine Andrews as joint tenants by Transferd V120908. Registered 29-5- e Pty. Limited by Transfer W503891. Registered 15-9-1986.	1984.		{			
CANCELLED						XZIZ
				****		
SEE AUTO FOLIO			— ··· ··· · · · · · · · · · · · · · ·	** · · · · · · · · · · · · · · · · · ·		
						ĺ

			SECOND SCHEDULE (continued)				<del></del>	
NATURE	INSTRUMENT NUMBER	DATE	PARTICULARS	ENTERED	Signature of Registrar-General		CANCELLATION	
Mortgage	1.03603	25-6 1968	to James make Love of begant Januare	22 8 1468	Jacobston!			7
Mortgage	m556790	17-12-1971	# The Commercial Bank of Questial Smited	17-1-1972	Jandolam	Discharged	44) لاحدا 20907	12 minus
X923252 <sup>P</sup> /lorto	gage to Bard lage to West	lays Austrai Dac Banking	ia (Finance)-Limited. Registe 199-5-1984. Corporation. Registered 21-10-1988.			Discharged	W503890	
		Pag Banking	201 por us 1011 - Neg 13 ter eu 21-10-1300 .					
				<u> </u>				
								· · · · · · · · · · · · · · · · · · ·
——————————————————————————————————————								
		- 15 (1-17)						
								Address of the second s
***************************************								
	01226							

ΜX

(Page 2 of 2 pages)

MOCUMENT SET 19 2001220 NOTE: ENTRIES RULED THROUGH AND AUTHENTICATED BY THE SEAL OF THE REGISTRAR-GENERAL ARE CANCELLED

۸ ۱

<u>6</u>

16863



## Historical Title



NEW SOUTH WALES LAND REGISTRY SERVICES - HISTORICAL SEARCH

SEARCH DATE

1/3/2021 7:32AM

FOLIO: A/23631

-----

First Title(s): SEE PRIOR TITLE(S)
Prior Title(s): VOL 10863 FOL 230

Recorded	Number	Type of Instrument	C.T. Issue
29/7/1989		TITLE AUTOMATION PROJECT	
25/8/1989		CONVERTED TO COMPUTER FOLIO	FOLIO CREATED CT NOT ISSUED
20/7/1994	U455645	LEASE	EDITION 1
	2818124 2818125	DISCHARGE OF MORTGAGE MORTGAGE	EDITION 2
25/7/2000	6970645	LEASE	EDITION 3
17/8/2006	AC535545	LEASE	EDITION 4
17/4/2009 17/4/2009		REQUEST LEASE	EDITION 5
7/3/2012	AG857682	LEASE	EDITION 6
6/12/2012	AH415025	CAVEAT	
12/6/2013	АН716473	APPLICATION FOR PREPARATION OF LAPSING NOTICE	
9/9/2018	AN695392	DEPARTMENTAL DEALING	EDITION 7 CORD ISSUED
11/2/2019	AP51085	DISCHARGE OF MORTGAGE	EDITION 8

\*\*\* END OF SEARCH \*\*\*

croydon site

PRINTED ON 1/3/2021



NEW SOUTH WALES LAND REGISTRY SERVICES - TITLE SEARCH

FOLIO: A/23631

----

LAND

---

LOT A IN DEPOSITED PLAN 23631

LOCAL GOVERNMENT AREA INNER WEST

PARISH OF CONCORD COUNTY OF CUMBERLAND

TITLE DIAGRAM DP23631

FIRST SCHEDULE

CONQUE PTY LIMITED

(T W503891)

SECOND SCHEDULE (4 NOTIFICATIONS)

-----

1 RESERVATIONS AND CONDITIONS IN THE CROWN GRANT(S)

2 F432123 RIGHT OF CARRIAGEWAY AFFECTING THE PART(S) SHOWN SO
BURDENED IN THE TITLE DIAGRAM
3 F432123 CROSS EASEMENTS (S181 B CONVEYANCING ACT, 1919)
AFFECTING THE PARTY WALL(S) SHOWN ON THE COMMON
BOUNDARY OF LOTS A AND B IN DP23631

F577802 RIGHT OF WAY APPURTENANT TO THE LAND ABOVE

DESCRIBED AFFECTING THE PART(S) SHOWN SO BURDENED IN

THE TITLE DIAGRAM

NOTATIONS

-----

UNREGISTERED DEALINGS: NIL

\*\*\* END OF SEARCH \*\*\*

croydon site

PRINTED ON 28/2/2021

<sup>\*</sup> Any entries preceded by an asterisk do not appear on the current edition of the Certificate of Title. Warning: the information appearing under notations has not been formally recorded in the Register. InfoTrack an approved NSW Information Broker hereby certifies that the information contained in this document has been provided electronically by the Registrar General in accordance with Section 96B(2) of the Real Property Act 1900.



## Historical Title



NEW SOUTH WALES LAND REGISTRY SERVICES - HISTORICAL SEARCH

SEARCH DATE

1/3/2021 7:31AM

FOLIO: B/23631

-----

First Title(s): SEE PRIOR TITLE(S)
Prior Title(s): VOL 6563 FOL 220

Recorded	Number	Type of Instrument		C.T. Issue
2/9/1989		TITLE AUTOMATION PROJE	ECT	LOT RECORDED FOLIO NOT CREATED
22/11/1989		CONVERTED TO COMPUTER	FOLIO	FOLIO CREATED CT NOT ISSUED
20/9/1996	2476982	DISCHARGE OF MORTGAGE		
20/9/1996	2476983	LEASE		EDITION 1
15/5/2001	7611161	NOTICE OF DEATH		EDITION 2
13/8/2008	AE147478	TRANSFER		
13/8/2008	AE147479	MORTGAGE		EDITION 3
2/2/2012	AG710551	DISCHARGE OF MORTGAGE		
2/2/2012	AG710552	MORTGAGE		EDITION 4
13/6/2014	AI658747	CAVEAT		
31/3/2015	AJ375490	WITHDRAWAL OF CAVEAT		
9/6/2015	AJ549474	DISCHARGE OF MORTGAGE		
9/6/2015	AJ549475	MORTGAGE		EDITION 5
24/9/2018	AN733525	DEPARTMENTAL DEALING		EDITION 6 CORD ISSUED

\*\*\* END OF SEARCH \*\*\*

croydon site

PRINTED ON 1/3/2021

Form: • 01T Release: 3.1





	www.lands.nsw.g	110011	Property Act 1900	AC14/4/8U
		Section 31B of the Real Property Act 1900 (R		gister. Section 96B RP Act requires tha
	the Register is m	ade available to any person for search upor		Office of State Revenue
	STAMP DUTY	Office of State Revenue use only		PSW Treasury
				Client No: 1411509
				DUY: \$2 Tress No. 5099473
			1	Asst dot data
	TOODENIA TITLE			
A)	TORRENS TITLE	B/23631	£	the state of the s
B)	LODGED BY	Document Name, Address or DX and	Telephone	CODES
			` L	EACONS AWYERS
		LLPN		VENOR PLACE
		123576E	TĒL: 933	0 8000 SYDNEY
		Reference: 26 556		(Sheriff)
C)	TRANSFEROR	Annie Wai See CHOI		
		Annie wai see Choi		
D)	CONSIDERATION	The transferor acknowledges receipt of the	consideration of \$ 500,00	0.00 and as regard
E)	ESTATE	the land specified above transfers to the t	ransferee <u>an estate in</u>	fee simple
F)	SHARE TRANSFERRED			
G)		Encumbrances (if applicable):		
	TRANSFEREE			
11,	TOUTO ENEE	Blistex Pty Ltd (ABN 12 125	057 776)	
I)		TENANCY:		
	DATE	& AUGUST 2008		
J)		erson(s) signing opposite, with whom		or the purposes of the Real
		equainted or as to whose identity Lam  1, signed this instrument in my presence.	Property Act 190	0 by the transferor.
	Offici wise satisfied	i, signed this instrument in my presence.		
	Signature of witne	:SS:	Signature of trans	teror:
		THE LABOR TO THE PARTY OF THE P		
	Name of witness:	RICHARD EDMONDS YEO SOLVOTOR		$\cdot$ $\bigcirc$
	Address of witnes	S: LVL 16, 25 BLIGH STREET SYDNEY NSW 2000	<u></u>	
	•	2104E1 11014 2000	•	
				he purposes of the Real Property
	•		Act 1900 by the perso	on whose signature appears below.
			ο:	
			Signature:	
			G:	
			Signatory's name: Signatory's capacity:	Claudio Venegas transferee's solicitor
			orginatory's capacity.	riansieree 2 Sonenor
	ALL BLANDUPTING	S MUST BE IN BLOCK CAPITALS		DEPARTMENT OF LANDS

Document Set ID: 34991326 Version: 1, Version Date: 15/06/2021

0605

LAND AND PROPERTY INFORMATION DIVISION

Iran





NEW SOUTH WALES LAND REGISTRY SERVICES - TITLE SEARCH

FOLIO: B/23631

-----

NO CERTIFICATE OF TITLE HAS ISSUED FOR THE CURRENT EDITION OF THIS FOLIO. CONTROL OF THE RIGHT TO DEAL IS HELD BY ING BANK (AUSTRALIA) LIMITED.

LAND

\_ \_ \_ \_

LOT B IN DEPOSITED PLAN 23631

LOCAL GOVERNMENT AREA INNER WEST

PARISH OF CONCORD COUNTY OF CUMBERLAND

TITLE DIAGRAM DP23631

FIRST SCHEDULE

\_\_\_\_\_

BLISTEX PTY LTD

(T AE147478)

#### SECOND SCHEDULE (7 NOTIFICATIONS)

\_\_\_\_\_

- 1 RESERVATIONS AND CONDITIONS IN THE CROWN GRANT(S)
- 2 F432123 RIGHT OF WAY APPURTENANT TO THE LAND ABOVE
  DESCRIBED AFFECTING THE LAND SHOWN SO BURDENED IN VOL
  6563 FOL 220
- 3 F432123 CROSS EASEMENTS (S181 B CONVEYANCING ACT, 1919)
  AFFECTING THE PARTY WALL(S) SHOWN ON THE COMMON
  BOUNDARY OF LOTS A & B IN DP23631
  4 F577802 RIGHT OF WAY AFFECTING THE LAND SHOWN SO BURDENED
- IN VOL 6563 FOL 220

  5 F577802 RIGHT OF WAY APPURTENANT TO THE LAND ABOVE
- 5 F577802 RIGHT OF WAY APPURTENANT TO THE LAND ABOVE

  DESCRIBED AFFECTING THE LAND SHOWN SO BURDENED IN VOL

  6563 FOL 220
- 6 F577802 CROSS EASEMENTS (S181 B CONVEYANCING ACT, 1919)
  AFFECTING THE PARTY WALL(S) SHOWN ON THE COMMON
  BOUNDARY OF LOTS B & C IN DP23631
- 7 AJ549475 MORTGAGE TO ING BANK (AUSTRALIA) LIMITED

NOTATIONS

-----

UNREGISTERED DEALINGS: NIL

\*\*\* END OF SEARCH \*\*\*

croydon site

PRINTED ON 28/2/2021

<sup>\*</sup> Any entries preceded by an asterisk do not appear on the current edition of the Certificate of Title. Warning: the information appearing under notations has not been formally recorded in the Register. Inforfack an approved NSW Information Broker hereby certifies that the information contained in this document has been provided electronically by the Registrar General in accordance with Section 968(2) of the Real Property Act 1900.



# Historical Title



NEW SOUTH WALES LAND REGISTRY SERVICES - HISTORICAL SEARCH

SEARCH DATE

1/3/2021 7:32AM

FOLIO: C/23631

First Title(s): SEE PRIOR TITLE(S)
Prior Title(s): VOL 7837 FOL 232

Recorded	Number	Type of Instrument	C.T. Issue
31/8/1989		TITLE AUTOMATION PROJECT	LOT RECORDED FOLIO NOT CREATED
24/10/1989		CONVERTED TO COMPUTER FOLIO	FOLIO CREATED CT NOT ISSUED
7/9/1990	Z205594	LEASE	EDITION 1
15/9/1992	E759173	LEASE	EDITION 2
6/12/1994	U708422	LEASE	EDITION 3
16/9/1996	2461783	LEASE	EDITION 4
10/11/1999	6335121	REQUEST	EDITION 5
17/11/2000	7225076	TRANSFER	
17/11/2000	7225077	MORTGAGE	EDITION 6
15/12/2004	AB161673	DISCHARGE OF MORTGAGE	
15/12/2004	AB161674	TRANSFER	
15/12/2004	AB161675	MORTGAGE	EDITION 7
28/8/2008	AD904939	LEASE	EDITION 8
15/9/2018	AN713171	DEPARTMENTAL DEALING	EDITION 9 CORD ISSUED

\*\*\* END OF SEARCH \*\*\*

croydon site

PRINTED ON 1/3/2021

		L 7225076 /Rev:23-Nov-2000 /NSW LRS /Pgs:ALL /Prt:01-Mar-202 gistrar-General /Src:INFOTRACK /Ref:croydon site 7727	
© UIII	Form 97-017		5076H
	Licence 10V/00	0096/96 New South Wales	
	Edition 9804	Real Property Act 1900	
			<u>                                     </u>
	STAMP DUTY	Office Cold Description	The second second
	STAMP DOTT	Office of State Revenue use only	Grade Grand
			الله الله الله الله الله الله الله الله
		\$2.00 994405 29.10.	99
		117703 27.70.	77
(Δ)	TORRENS TITLE		
(71)	TOTAL TITLE	if appropriate, specify the part of state transferred	
		C/23631	
(B)	LODGED BY	LTO Box Name. Address or DX and Telephone WBC	CODES
		1 AATT	
			Т
		271	<b>TS</b> (s713)
		377 Reference (optional): 64/88710 - BCB	TW (Sheriff)
(C)	TRANSFEROR		
		MARGARET SUNG	
		m - 6 - 1 - 1 - 1 - 1 - 1 - 1 - 1 - 1 - 1	as as a said the trail specified about
(D)		The transferor acknowledges receipt of the consideration of \$277,000.00 and	as regards the rand specified above
		transfers to the transferee an estate in fee simple	
(E)		tumbrances (if applicable)   RENS.   N C.G. 2	3
_	SINTEN	silin's 39	
(F)	TRANSFERSE	THONG DONG	j
	187 187	DONG THONG NGO & LI XIN NI	i
	1998 ALTEHY	1	<u> </u>
(C)		TENANCY: JOINT TENANTS	
(G)		TENANCE, SOLVE LEVANES	,,,,,,,,,,,,,,,,,,,,,,,,,,,,,,,,,,,,,,
(11)	We costification de	dealing correct for the purposes of the Real Property Act 1900. DATE: 24	-12-99
(11)			•
	Signed in hiv pre	resence by the transferor who is personally known to me.	,
	$\approx$		
	Signature of with	itness. Signature of transferor:	
	_	FRANCE CHOI	/2
	Name of witness		
	34 Mach	The strike	
	Address of witne	ness.	
	Signed in my pro	resence by the transferce who is personally known to me	
	-	THE TRANSFEREES	
	Signature of with	itness: Signature of transferee:	
	Name of witness	SS:	nell
	Address of witne	ucss If signed on the transferce's t	chalf by a solicitor or licensed
	, idd, egg of mille	conveyancer, show the signator	y's full name and capacity below
		NEVILLE ROSS BANWELL	110/79.
		NEVILLE ROSS BANWELL'	SULICITOR
		must be in block capitals.	
		on this form (97-01T-2)  Page 1 of	ed by (LTO use)
	is available from	om the Land Titles Office number additional pages sequentially Checke	is in (610 iise)
	nt Set ID: 34991326		Son
Version:	1, Version Date: 15/0	5/06/2021	



NEW SOUTH WALES LAND REGISTRY SERVICES - TITLE SEARCH

FOLIO: C/23631

NO CERTIFICATE OF TITLE HAS ISSUED FOR THE CURRENT EDITION OF THIS FOLIO. CONTROL OF THE RIGHT TO DEAL IS HELD BY CITIGROUP PTY LIMITED.

#### LAND

\_ \_ \_ \_

LOT C IN DEPOSITED PLAN 23631

LOCAL GOVERNMENT AREA INNER WEST

PARISH OF CONCORD COUNTY OF CUMBERLAND

TITLE DIAGRAM DP23631

FIRST SCHEDULE

-----

EN ZHI ZHOU (T AB161674)

#### SECOND SCHEDULE (8 NOTIFICATIONS)

-----

1	RESERVATI	ONS AND CONDITIONS IN THE CROWN GRANT(S)
2	F432123	RIGHT OF CARRIAGEWAY APPURTENANT TO THE LAND ABOVE
		DESCRIBED AFFECTING THE LAND SHOWN IN VOL 7837 FOL 232
3	F577802	RIGHT OF WAY APPURTENANT TO THE LAND ABOVE
		DESCRIBED AFFECTING THE LAND SHOWN IN VOL 7837 FOL 232
4	F577802	CROSS EASEMENTS (S181 B CONVEYANCING ACT, 1919)
		AFFECTING THE PARTY WALL(S) SHOWN ON THE COMMON
		BOUNDARY OF LOTS C & B IN DP23631
5	H288540	CROSS EASEMENTS (S181 B CONVEYANCING ACT, 1919)
		AFFECTING THE PARTY WALL(S) SHOWN ON THE COMMON
		BOUNDARY OF LOTS C & D IN DP23631
6	F929332	RIGHTS OF WAY AFFECTING THE LAND SHOWN IN VOL 7837
		FOL 232
7	AB161675	MORTGAGE TO CITIGROUP PTY LIMITED
8	AD904939	LEASE TO ZHI AUSTRALIA PTY LTD OF FRONT SHOP, GROUND
		FLOOR, 616 PARRAMATTA RD, CROYDON. EXPIRES:

24/10/2010. OPTION OF RENEWAL: 3 YRS.

#### NOTATIONS

\_\_\_\_\_

UNREGISTERED DEALINGS: NIL

\*\*\* END OF SEARCH \*\*\*

croydon site

PRINTED ON 28/2/2021

<sup>\*</sup> Any entries preceded by an asterisk do not appear on the current edition of the Certificate of Title. Warning: the information appearing under notations has not been formally recorded in the Register. InfoTrack an approved NSW Information Broker hereby certifies that the information contained in this document has been provided electronically by the Registrar General in accordance with Section 96B(2) of the Real Property Act 1900.

Office of the Registrar-General /Src:INFOTRACK /Ref:croydon site

# FICATE OF TITLE



WARNING: THIS DOCUMENT MUST NOT BE REMOVED FROM THE LAND TITLES OFFICE

NEW SOUTH WALLES

00

Appln. No. 1520

Prior Title Vol. 4381 Fol.



AL PROPERTY ACT, 1900

Edition issued 28-8-1974

I certify that the person described in the First Schedule is the registered proprietor of the undermentioned estate in the land within described subject nevertheless to such exceptions encumbrances and interests as are shown in the Second Schedule.

Registrar General.



#### PLAN SHOWING LOCATION OF LAND

LENGTHS ARE IN METRES

CANCELLED

PARRAMATTA RDSEE AUTO TOME 7.495 E D 252.93 0.5

N799135PG

1:500 REDUCTION RATIO

ESTATE AND LAND REFERRED TO

Estate in Fee Simple in Lot D in Deposited Plan 23631 in the Municipality of Ashfield, Parish of Concord and County of Cumberland being part of Portion 253 granted to John Townson on 1-6-1793.

#### FIRST SCHEDULE

ROBERT GOWN TRIPTES of Croydon, Chemist.

#### SECOND SCHEDULE

- Reservations and conditions, if any contained in the Crown Grant above referred to.
- Mortgage No. N799135 to Helen Bowden Dea of Turramurra, Married Woman. Discharged P718193

- 3. f432123 Right of Carriageway appurtenant to the land above described affecting the part of Lot A in DP 23631 shown as "Site of Proposed R.O.W. 15' wide and variable width" in DP 23631
  4. F577802 Right of way appurtenant to the land above described affecting the part of lot B in DP 23631 shown as "Site of Proposed R.O.W. 15' wide and variable width" in DP 23631
  5. F577802 Right of way affecting the part of the land above described shown as "Site of proposed R.O.W. 15' wide and variable width" in DP 23631
  6. F929332 Right of way affecting the part of the land above described shown as "Site of proposed R.O.W. 15' wide and variable width" in DP 23631.
  7. Cross easements created pursuant to Sec 1818 Conveyancing Act. 1919 affecting the party walls
- Cross easements created pursuant to Sec 181B Conveyancing Act, 1919 affecting the party walls shown on the boundary between lots C and D in DP 23631.

70°8

FIRST SCHEDULE (continued)					
REGISTERED PROPRIETOR	NATURE	INSTRUMENT		ENTERED	Signature of Registrar Gener
ginald Sidney Laming of Kogarah Motor Trader  berto Alesso and Rosa Alesso as joint tenants by Transfer W84411 (1882) egistered 23-4-1987	Prensfer	P718194	DATE	<del>17-5-1976</del>	Registrar Gener
i Cheng Lu and Kay Low as joint tenants by Transfer X352034. Registered 9 3 1988					
m San Thng by Transfer X486190. Registered 12-4-1988.					
CAROCLED					
				****	
SEL NUTO FOLIO					-

87

12524

				SECOND SCHEDULE (continued)					
	NATURE	INSTRUMENT NUMBER	DATE	PARTICULARS	ENTERED	Signature of Registrar General	C	ANCELLATION	
	X486191P Mort	gage to Aust	ralia And Ne	w Zealand Banking Group Limited. Registered 12-4-1988.					-
_									
_									
_			·						:
_									
_									
_									
_		· · · · · · · · · · · · · · · · · · ·							
			The second secon						
		- Addition than surprise to the Special Conference of the Special Conference on the Special Conf							
	**************************************	The state of the s							P. A. C. L. C.
			#### \$ \$ \$ \$ \$ \$ \$ \$ \$ \$ \$ \$ \$ \$ \$ \$ \$				·		1
		And the second constraints of the format for a second representation of the second sec							1000
	Manage and the control of the contro							•	
_		٠.							



# Historical Title



NEW SOUTH WALES LAND REGISTRY SERVICES - HISTORICAL SEARCH

SEARCH DATE

1/3/2021 7:32AM

FOLIO: D/23631

-----

First Title(s): SEE PRIOR TITLE(S)
Prior Title(s): VOL 12524 FOL 87

Recorded		Type of Instrument	C.T. Issue
29/7/1989		TITLE AUTOMATION PROJECT	LOT RECORDED FOLIO NOT CREATED
11/9/1989		CONVERTED TO COMPUTER FOLIC	FOLIO CREATED CT NOT ISSUED
30/1/1990	Y794612	CAVEAT	
17/4/1990	Y947903	WITHDRAWAL OF CAVEAT	
3/12/1991	E101557	DISCHARGE OF MORTGAGE	
3/12/1991		TRANSFER	EDITION 1
25/8/1997	3348416	TRANSFER	
25/8/1997		MORTGAGE	EDITION 2
16/4/1998	3918970	DISCHARGE OF MORTGAGE	
	3918971		
16/4/1998		MORTGAGE	EDITION 3
6/11/2002	9103094	DISCHARGE OF MORTGAGE	
6/11/2002	9103095	MORTGAGE	EDITION 4
5/8/2013	AH925727	DISCHARGE OF MORTGAGE	
5/8/2013	AH925728	TRANSFER	
5/8/2013	АН925729	MORTGAGE	EDITION 5
4/3/2016	AK263463	DISCHARGE OF MORTGAGE	
4/3/2016	AK263464	TRANSFER	EDITION 6
28/11/2017	AM922875	TRANSFER	
28/11/2017	AM922876	MORTGAGE	EDITION 7 CORD ISSUED

\*\*\* END OF SEARCH \*\*\*

croydon site

PRINTED ON 1/3/2021

RP 13 1985	gistrar-General /Src:INFOTRACK /Ref:croy	B		E 101558 F
South W	A2-	TRANSFER	of	
	A P	REAL PROPERTY ACT, 1900	T	
			\$	
DESCRIPTION OF LAND	Torrens Title Reference	If Part Only, Delete Whole and Give Det	lails L	ocation
Note (a)		WHOLE  COMPRISED  763/	Croydon	
TRANSFERÖR Note (b) S	NAM SAN THNG of 88 Gordon Cre	escent, Lane Cove		
ESTATE C	(the abovenamed TRANSFEROR) hereby acknowledges rece and transfers an estate in fee simple in the land above described to the TRANSFEREE	ipt of the consideration of \$ 213,00	00.00	
TRANSFEREE Note (d)	CHO TAK WU and WAI YI LO of 2	5 Ronald Avenue, Den	istone East	OFFICE USE ONLY
TENANCY Note (e)	as joint tenants/ <del>tenants in common</del>			
PRIOR STORES ENCUMBRANCES Note (f)	subject to the following PRIOR ENCUMBRANCES 1	3.		
EXECUTION Note (g)	DATE  We hereby certify this dealing to be correct for the purposes.  Signed in my presence by the transferor who is personally kn			
	Signature of Witness  だいけれた。いう  Name of Witness (BLOCK LETTERS)		A.	
	63 YERE ST. EV DINEM  Address and occupation of Witness  894617 0 E	beyont		ensigning the thing the start of the start o
ole (g)	Signed in my presence by the transfered who is personally kn		LYONS PURMANT TO POWER	OF MITORMEN REGIST
	Signature of Witness  Name of Witness (BLOCK LETTERS)	rot		CH POWER.
	Address and occupation of Witness		Signature of the XXXXXXXXXXXXXXXXXXXXXXXXXXXXXXXXXXX	materea's solici
BE COMPLETED LODGING PARTY	LODGED BY WU C) CO	CT OTHER	BENNY LOCATION OF DOCUMENT	LUT
otes (h) d (i)	UNIVERSAL		Herewith.	
	46214		In L.T.O. with	
ICE USE ONLY	Delivery Box Number  Checked Passed REGISTERED -	-19	Produced by	
	[hegh	Secondary Directions		
	Signed Extra Fee	Delivery Directions		

(A) LAND TRANSFERRED  Show no more than 20 References to Title. If appropriate, specify the share transferred.    FOLIO IDENTIFIER D/23631		~97-01T	•	(	<u>(</u> ) .	TRANSFER Real Property Act, 1900		3348416
Show no store than 20 References to Title. If appropriate, specify the share transferred.   FOLIO IDENTIFIER D/23631				•06	*Z\$	UQ 9MATSitice E0\16481	of Sale Beneficons only	
Show no more than 20 References to Tile. If approprists, specify the share transferred.   FOLIO IDENTIFIER D/23631	(A)	LAND TRANSFI						
REFERENCE (max 15 characters): \$2388075 W841  O TRANSFEROR  SHO. TAK. WU. and WAI. XI. LO.  acknowledges receipt of the consideration of .\$245,000.00. and as regards the land specified above transfers to the Transferee an estate in fee simple subject to the following ENCUMBRANCES 1. 2. 3.  For TRANSFEREE  T (\$713 LGA) EVELYN TSUI HOON TAN and THOMAS KWOK YIN LEE  We certify this dealing correct for the purposes of the Real Property Act, 1900. DATED  We certify this dealing correct for the purposes of the Real Property Act, 1900. DATED  We certify this dealing correct for the purposes of the Real Property Act, 1900. DATED  FORD WANG  Name of Witness (BLOCK LETTERS)  FLAT C,6/F. SAN ON ST. TUEN MUN, N.T. HONG KONG  Address of Witness  Name of Witness (BLOCK LETTERS)  Name of Witness (SLOCK LETTERS)	,A.J	Show no more than	20 References to		FOLI	O IDENTIFIER D/236	31	
C) TRANSFEROR  CHO.TAK.WU. and .WAI.YI.LO.  D) acknowledges receipt of the consideration of\$245,000.00. and as regards the land specified above transfers to the Transferee an estate in fee simple subject to the following ENCUMBRANCES 1. 2. 3.  F) TRANSFEREE  T  (S713 LGA)  (Sheriff)  TENANCY: Joint tenants  EVELYN TSUI HOON TAN and THOMAS KWOK YIN LEE  (S713 LGA)  (Sheriff)  TENANCY: Joint tenants  H) We certify this dealing correct for the purposes of the Real Property Act, 1900.  Signed in my presence by the Transferor who is personally known to me.  Signature of Winness  FORD WANG  Name of Winness (BLOCK LETTERS)  Signature of Winness  Signature of Winness  Signature of Winness  Signature of Winness  Signature of Transferor  Signature of Winness  Signature of Transferor  Signature of Transferor  Signature of Transferor Solicitor.  Signature of Transferod Solicitor.  Signature of Transferod Solicitor.  Signature of Transferod Solicitor.  Signature of Transferod Solicitor.	(B)	LODGED BY			L.T.O. Bo	ox Name, Address or DX as	nd Telephone	
REFERENCE (max. 15 characters): \$23 \$0075 W8 tt)  C) TRANSFEROR  CHO. TAK. MU. and. WAI. YI. LO.  D) acknowledges receipt of the consideration of .\$245,000.00.  and as regards the land specified above transfers to the Transferee an estate in fee simple  subject to the following ENCUMBRANCES 1. 2. 3.  F) TRANSFEREE  T S S(713 LOA)  (Sheriff) TENANCY: Joint tenants  H) We certify this dealing correct for the purposes of the Real Property Act, 1900. DATED  (Signed in my presence by the Transferor who is personally known to me.  Signature of Witness  FORD WANG  Name of Witness (BLOCK LETTERS)  Signature of Witness  Signature of Witness  Name of Witness (BLOCK LETTERS)  Signature of Witness  Signature of Witness  Signature of Witness  Name of Witness (BLOCK LETTERS)  Signature of Transferred S Solicitor.  Signature of Transferred S Solicitor.  Signature of Transferred S Solicitor.		-	essent to the second		371	<b>≤</b>	<b>ω</b> β <u>C</u>	
D) acknowledges receipt of the consideration of\$245_000_00 and as regards the land specified above transfers to the Transferee an estate in fee simple  E) subject to the following ENCUMBRANCES 1. 2. 3.  F) TRANSFEREE  T (s713_1OA) (Spriff)  TENANCY: Joint tenants  H) We certify this dealing correct for the purposes of the Real Property Act, 1900. DATED  Signature of Winess (BLOCK LETTERS)  FLAT C,6/F. SAN ON ST. TUEN MUN, N.T. HONG KONG  Address of Witness  Signature of Winess (BLOCK LETTERS)  Name of Witness (BLOCK LETTERS)							•	MBHI
D) acknowledges receipt of the consideration of\$245_000.00  and as regards the land specified above transfers to the Transferee an estate in fee simple  E) subject to the following ENCUMBRANCES 1. 2. 3.  F) TRANSFEREE  T  (S713 LGA)  TW  (Sheriff)  TENANCY: Joint tenants  EVELYN TSUI HOON TAN and THOMAS KWOK YIN LEE  TENANCY: Joint tenants  I) We certify this dealing correct for the purposes of the Real Property Act, 1900. DATED  Signature of Windess  FORD WANG  Name of Winess (BLOCK LETTERS)  FLAT C,6/F. SAN ON ST. TUEN MUN, N.T. HONG KONG  Address of Winess  Signature of Winess  Signature of Winess  Name of Witness (BLOCK LETTERS)  Signature of Winess  Name of Witness (BLOCK LETTERS)  Address of Witness  Name of Witness (BLOCK LETTERS)  Address of Witness  Signature of Transfered's Solicitor.	C)	TRANSFEROR			СНО	TAK WU and WAI YI	LO.	
Signature of Witness  FORD WANG  Name of Witness (BLOCK LETTERS)  FLAT C,6/F. SAN ON ST. TUEN MUN, N.T. HONG KONG  Address of Witness  Signature of Transferee who is personally known to me.  Signature of Witness  Name of Witness  Name of Witness  Signature of Witness  Signature of Transferee S Solicitor.								
Signature of Witness FORD WANG  Name of Witness (BLOCK LETTERS)  FLAT C,6/F. SAN ON ST. TUEN MUN, N.T. HONG KONG  Address of Witness  Signature of Transferor  Signature of Witness  Name of Witness (BLOCK LETTERS)  Address of Witness  Signature of Transfered's Solicitor.	₽)		T T\$ (s713 LGA)		EVEL	YN TSUI HOON TAN a		E
Signature of Witness  Signature of Transferor  Signature of Witness  Signature of Witness  Signature of Witness  Signature of Witness  Signature of Transfered s Solicitor	F) 3)	TRANSFEREE  We certify this d	T TS (s713 LGA) TW (Sheriff)	TENANC	EVELY: Join:	YN TSUI HOON TAN a t tenants Real Property Act, 1900.	nd THOMAS KWOK YIN LE	E 1997
Signature of ,Witness  Name of Witness (BLOCK LETTERS)  Address of Witness  Signature of Transfered's Solicitor	F) 3)	We certify this disigned in my pro	T TS (s713 LGA) TW (Sheriff)  lealing correct esence by the TS	TENANCY for the pury	EVELY: Join:	YN TSUI HOON TAN a t tenants Real Property Act, 1900.	nd THOMAS KWOK YIN LE	T 1997
Signature of Witness  Name of Witness (BLOCK LETTERS)  Address of Witness  Signature of Transfered's Solicitor	F) F)	We certify this disigned in my pro	T TS (s713 LGA) TW (Sheriff)  lealing correct esence by the TS Signature of WANG me of Witness (BI SAN ON ST	for the purp Transferor v Twinsess	EVEL  Y: Join  poses of the who is perso  ERS)	YN TSUI HOON TAN at tenants  Real Property Act, 1900.  mally known to me.	DATED 14 Augus	T 1997
Address of Witness Signature of Transfered's Solicitor	F) F) F)	We certify this dissipated in my present the FORD  National Process of the Ford the	T TS (s713 LGA) TW (Sheriff)  dealing correct esence by the TS Signature of WANG me of Witness (BI SAN ON ST Address of	for the purport of th	EVEL  Y: Join  poses of the  who is perso  ERS)  UN, N.T.	YN TSUI HOON TAN at tenants  Real Property Act, 1900.  maily known to me.	DATED 14 Augus	T 1997
Signature of Transferee's Solicitor	F)	We certify this dissipated in my present the FORD  National Process of the Ford the	T TS (s713 LGA) TW (Sheriff)  dealing correct esence by the TS Signature of WANG me of Witness (BI SAN ON ST Address of esence by the TS and the San CN ST Addre	for the purp Fransferor volumes f Witness LOCK LETTE TUEN M Witness	EVEL  Y: Join  poses of the  who is perso  UN, N.T.	YN TSUI HOON TAN at tenants  Real Property Act, 1900.  maily known to me.	DATED 14 Augus	T 1997
Terry Shanahan	F) G) H)	We certify this designed in my pro-	T TS (s713 LGA) TW (Sheriff)  lealing correct esence by the TS Signature of WANG me of Witness (BI SAN ON ST Address of	for the purport of th	EVEL  Y: Join  poses of the who is perso  ERS)  UN, N.T.	YN TSUI HOON TAN at tenants  Real Property Act, 1900.  maily known to me.	DATED 14 Augus	I 1997

Req:R4	26200 /Doc:DL 3918971 ,	/Rev:20-Apr-1998 /NSW LF neral /Src:INFOTRACK /Re	RS /Pgs:ALL /Prt:0:	1-Mar-2021 08:47 /Seq:1 of 1
<b>\</b>	Form: 97-01T Licence: 10V/0096/95 Printed: 0897LTO	()TRA New	NSFER South Wales operty Act 1900	3918971 R
	Instructions for filling out this form are available from the Land Titles Office	Office of State Revenue use o	nly	
		\$2.00 \$2.00	* *0/88188703 * * * * * * * * * * * * * * * * * * *	
(A)	LAND TRANSFERRED If appropriate, specify the share or part transferred.	FOLID IDENT	IFIER No.	D/23631
(B)	LODGED BY	LTO Box Name, Addr	ess or DX and Telephon	e
		377 Reference (1	5 character maximum):	01835848 -W-MT
(C)	TRANSFEROR EVELYN	J TSUI HOON T	AN & THOM	AS KWOK YIN LEE
(D)		onsideration of\$.26.C ed above transfers to the transfer		
(E)	Encumbrances (if applicable):		•	3
(F)	TRANSFEREE T TS (s713 LGA) TW	CHRISTOS	KOUKOUT	TAS
(G)	(Sheriff)	TENANCY:		
(H)	Signed in my presence by the  Signature of Launen  Name of Witness (B)	transferor who is personally kn  f Witness  LOCK LETTERS)  ROAD Hustvul	own to me.	2 April 1998.  M Signature of Transferor
	Signed in my presence by the	transferee who is personally kn	own to me.	
	Signature o	f Witness		Foolo
	Name of Witness (BI	LOCK LETTERS)	UERON If signed on the	Signature of Transferee 'S SOLIC IT OR SIGNATURE TO ARIE BOO ART transferee's behalf by a solicitor or licensed
	Address of		conveyancer, sh	now the signatory's full name in block letters.
		Page 1 o	fl	Checked by (LTO use)

سعرا

j	Form: 01T Licence: 01-05-02: Licensee: LEAP Le Firm name: Bull, Son PRIVACY NOTE: Se by this form for the	gal Software Pty & Schmidt ction 31B of the	Limited (13) New S	Outh Wales perty Act 1900  Act) authorises the Registre Real Property Act Re	AH92572  Tar General to collect the lift  gister. Section 968 RP	ormation requi
t		available to any	person for search upon payr ate Revenue use only		Office of State F NSW Treasury Client No: 119578250 Duty: 10 Trens Asst details:	Revenue
(A)	TORRENS TITLE	D/23631				
(B)	LODGED BY	Document Collection Box	Name, Address or DX, T Level 5, Building C 1 Homebush Bay D Rhodes NSW 2138	rive LLPN:	Account Number if any	CODES T
(C)	TRANSFEROR	Christos KO		47502		1 1 4 4
(E) (F) (G)	SHARE TRANSFERRED		entioned land transfers to th	ie transferee an estate in f	ee simpie.	
,		Encumbranc	es (if applicable):			
	TRANSFEREE		velopments Pty Ltd ACN	111 497 968		
(H)				111 497 968		
(H) (I)	DATE	St Peters De TENANCY:	velopments Pty Ltd ACN		the purposes of the Real l	Property Act
(H) (I)	DATE I certify I am an esigned this dealing [See note* below] Signature of wither	St Peters De  TENANCY:  eligible witness ag in my presence  ess:	and that the transferor	Certified correct for	or.	Property Act
(H) (I)	DATE I certify I am an esigned this dealing [See note* below] Signature of wither	St Peters De  TENANCY:  cligible witness: g in my presence  ess:  Sis: Suite 281,	and that the transferor	Certified correct for 1900 by the transfer Signature of transfer	the purposes of the Real te transferee by the person	Property Act
(H) (I)	DATE I certify I am an esigned this dealin [See note* below] Signature of witness:	St Peters De  TENANCY:  cligible witness: g in my presence  ess:  Sis: Suite 281,	and that the transferor	Certified correct for 1900 by the transfer Signature of transfer Certified correct for 1900 on behalf of the signature appears be Signature:	the purposes of the Real set transferee by the person selow.	Property Act whose
(H) (J)	DATE I certify I am an esigned this dealin [See note* below] Signature of witness:	St Peters De  TENANCY:  cligible witness: g in my presence  ess:  Sis: Suite 281,	and that the transferor	Certified correct for 1900 by the transfer Signature of transfer Certified correct for 1900 on behalf of the signature appears be	the purposes of the Real te transferee by the person elow.  Sarah Newman	Property Act whose

<sup>\*</sup> s117 RP Act requires that you must have known the signatory for more than 12 months or have sighted identifying documentation.

Req:R426	202 /Doc:DL A	K263464 /Rev:08-Mar-2016 /NSW LRS /Pgs:ALL /Prt:01-Mar-2021 08:47 /Seq:1 of 1 trar-General /Src:INFOTRACK /Ref:croydon site
0 011100		1,845041 10041 014 1044 0144 0144 0144 0144
	Form: 01T Release: 6·1	TRANSFER WILLIAM WILLI
		Real Property Act 1900  AK263464H
	PRIVACY NOTE:	Section 31B of the Real Property Act 1900 (RP Act) authorises (I
	by this form for the Register is ma	the establishment and maintenance of the Real Property Act Register.—Section-96B-RP Act requires that ade available to any person for search upon payment of a fee, if any Office of State Revenue
	STAMP DUTY	Office of State Pevenue use only
		CHARLING LATING CCACOCK
		Duty: SLO Trans No: SSS (45)
		Assi delates
(A)	TORRENS TITLE	D/23631
(B)	LODGED BY	Document Name, Address or DX, Telephone, and Customer Account Number if any CODES
		Collection VARNAI MORRISON  Box  CAMPSIS
		BOX DX 3804 CAM PSIC 111 T 97893790
		Reference: WM RACHWAN
(C)	TRANSFEROR	
, ,		ST PETERS DEVELOPMENTS PTY LTD (ACN 111 497 968)
(D)	CONSIDERATION	The transferor acknowledges receipt of the consideration of \$ 1,000,000.00 and as regards
(E)	ESTATE	the abovementioned land transfers to the transferee an estate in fee simple
(F)	SHARE	Whole
(G)	TRANSFERRED	Encumbrances (if applicable):
	TATE AND SEVENED	
) (N 1411509	sw)	ANTOINE RACHWAN & LINA RA <b>S</b> HWAN
(1)	Contraction of the second	TENANCY: Joint Tenants
ALTERAT	ION NOTED J	3 March 2016
(J)		for the purposes of the Real Property Act 1900
		pehalf of the company named below by the (s) whose signature(s) appear(s) below
	pursuant to the au	thority specified.
	Company: 4	ST PETERS DEVELOPMENTS PTY LTD ACN III 497 968
	_	ECTION 127 OF THE CORPORATIONS ACT, 2001
	Signature of author	orised person: Signature of authorised person:
	Name of authorise	the state of the s
	Office held:	Sole Director Secretary Office held:
		, ,
		Certified correct for the purposes of the Real Property Act
		1900 on behalf of the transferee by the person whose signature appears below. $\wedge$
		Signature:
		A At At At
		Journ 1
•		Signatory's name: Wayne Morrison
		Signatory's capacity: solicitor tous transferences
(K)	The transferee's	solicitor certifies that the eNOS data relevant to this dealing has been submitted and stored under
	eNOS ID No. 1	001806 Full name: Wayne Morrison Signature:
		uires that you must have known the signatory for more than 12 months or have sighted identifying documentation.
	ALL HANDWRITING M	TUST BE IN BLOCK CAPITALS Page 1 of 1





NEW SOUTH WALES LAND REGISTRY SERVICES - TITLE SEARCH

FOLIO: D/23631

-----

NO CERTIFICATE OF TITLE HAS ISSUED FOR THE CURRENT EDITION OF THIS FOLIO. CONTROL OF THE RIGHT TO DEAL IS HELD BY AUSTRALIA AND NEW ZEALAND BANKING GROUP LIMITED.

LAND

----

LOT D IN DEPOSITED PLAN 23631

LOCAL GOVERNMENT AREA INNER WEST

PARISH OF CONCORD COUNTY OF CUMBERLAND

TITLE DIAGRAM DP23631

FIRST SCHEDULE

-----

HABIB LAHOOD

(T AM922875)

#### SECOND SCHEDULE (7 NOTIFICATIONS)

-----

- 1 RESERVATIONS AND CONDITIONS IN THE CROWN GRANT(S)
- 2 F432123 RIGHT OF CARRIAGEWAY APPURTENANT TO THE LAND ABOVE
  DESCRIBED AFFECTING THE PART OF LOT A IN DP23631 SHOWN
  AS SITE OF PROPOSED R.O.W. 15' WIDE AND VARIABLE WIDTH
  IN DP23631
- 3 F577802 RIGHT OF CARRIAGEWAY APPURTENANT TO THE LAND ABOVE
  DESCRIBED AFFECTING THE PART OF LOT B IN DP23631 SHOWN
  AS SITE OF PROPOSED R.O.W. 15' WIDE AND VARIABLE WIDTH
- IN DP23631

  4 F577802 RIGHT OF WAY AFFECTING THE PART OF THE LAND ABOVE
  DESCRIBED SHOWN AS SITE OF PROPOSED R.O.W. 15' WIDE
  AND VARIABLE WIDTH IN DP23631
- F929332 RIGHT OF WAY AFFECTING THE PART OF THE LAND ABOVE DESCRIBED SHOWN AS SITE OF PROPOSED R.O.W. 15' WIDE AND VARIABLE WIDTH IN DP23631
- 6 H288540 CROSS EASEMENTS (S181 B CONVEYANCING ACT, 1919)
  AFFECTING THE PARTY WALL(S) SHOWN ON THE COMMON

BOUNDARY OF LOTS C AND D IN DP23631

7 AM922876 MORTGAGE TO AUSTRALIA AND NEW ZEALAND BANKING GROUP LIMITED

NOTATIONS

\_\_\_\_\_

UNREGISTERED DEALINGS: NIL

\*\*\* END OF SEARCH \*\*\*

croydon site

PRINTED ON 28/2/2021

<sup>\*</sup> Any entries preceded by an asterisk do not appear on the current edition of the Certificate of Title. Warning: the information appearing under notations has not been formally recorded in the Register. InfoTrack an approved NSW Information Broker hereby certifies that the information contained in this document has been provided electronically by the Registrar General in accordance with Section 96B(2) of the Real Property Act 1900.



# Historical Title



NEW SOUTH WALES LAND REGISTRY SERVICES - HISTORICAL SEARCH

SEARCH DATE

1/3/2021 7:32AM

FOLIO: E/23631

First Title(s): SEE PRIOR TITLE(S)
Prior Title(s): VOL 6733 FOL 248

	Recorded	Number	Type of Insti	rument	C.T. Issue
	2/9/1989		TITLE AUTOMA	FION PROJECT	LOT RECORDED FOLIO NOT CREATED
	5/12/1989		CONVERTED TO	COMPUTER FOLIO	FOLIO CREATED CT NOT ISSUED
2	4/10/1995	0632073	CAVEAT		
	6/2/1996	0891322 0891323 0891324 0891325	WITHDRAWAL OF DISCHARGE OF DISCHARGE OF TRANSFER	MORTGAGE	EDITION 1
	19/1/2001	7358256	MORTGAGE		EDITION 2
	1/9/2018	AN678863	DEPARTMENTAL	DEALING	EDITION 3 CORD ISSUED

\*\*\* END OF SEARCH \*\*\*

croydon site

PRINTED ON 1/3/2021





NEW SOUTH WALES LAND REGISTRY SERVICES - TITLE SEARCH

FOLIO: E/23631

NO CERTIFICATE OF TITLE HAS ISSUED FOR THE CURRENT EDITION OF THIS FOLIO. CONTROL OF THE RIGHT TO DEAL IS HELD BY AUSTRALIA AND NEW ZEALAND BANKING GROUP LIMITED.

LAND

----

LOT E IN DEPOSITED PLAN 23631

LOCAL GOVERNMENT AREA INNER WEST

PARISH OF CONCORD COUNTY OF CUMBERLAND

TITLE DIAGRAM DP23631

FIRST SCHEDULE

-----

HABIB ANTHONY LAHOOD JAMES ANTHONY LAHOOD

AS TENANTS IN COMMON IN EQUAL SHARES

(T 0891325)

#### SECOND SCHEDULE (5 NOTIFICATIONS)

-----

1	RESERVATI	ONS AND CONDITIONS IN THE CROWN GRANT(S)
2	F432123	RIGHT OF WAY APPURTENANT TO THE LAND ABOVE
		DESCRIBED AFFECTING THE LAND SHOWN SO BURDENED IN VOL
		6733 FOL 248
3	F577802	RIGHT OF WAY APPURTENANT TO THE LAND ABOVE
		DESCRIBED AFFECTING THE LAND SHOWN SO BURDENED IN VOL
		6733 FOL 248
4	F929332	RIGHT OF WAY APPURTENANT TO THE LAND ABOVE
		DESCRIBED AFFECTING THE LAND SHOWN SO BURDENED IN VOL
		6733 FOL 248
5	7358256	MORTGAGE TO AUSTRALIA AND NEW ZEALAND BANKING GROUP
		LIMITED

NOTATIONS

\_\_\_\_\_

UNREGISTERED DEALINGS: NIL

\*\*\* END OF SEARCH \*\*\*

croydon site

PRINTED ON 28/2/2021

<sup>\*</sup> Any entries preceded by an asterisk do not appear on the current edition of the Certificate of Title. Warning: the information appearing under notations has not been formally recorded in the Register. InfoTrack an approved NSW Information Broker hereby certifies that the information contained in this document has been provided electronically by the Registrar General in accordance with Section 96B(2) of the Real Property Act 1900.

35



NEW SOUTH WALES

REAL PROPERTY ACT, 1900

**EDITION ISSUED** 


1979

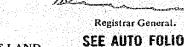
Appln No 1520

Prior Title Vol. 1790 Fol. 75 I certify that the person described in the First Schedule is the registered proprietor of the undermentioned estate in the land within described subject

nevertheless to such exceptions encumbrances and interests as are shown in the Second Schedule.





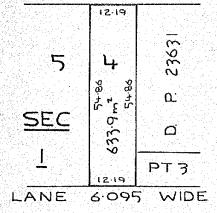




PLAN SHOWING LOCATION OF LAND

LENGTHS ARE IN METRES

PARRAMATTA RD





REDUCTION 008:1 OITAR

ESTATE AND LAND REFERRED TO

Estate in Fee Simple in Lot 4 of Section 1 in Deposited Plan 4501 in the Municipality of Ashfield Parish of Concord and County of Cumberland being part of Portion 253 granted to John Townson on 1-6-1793.

FIRST SCHEDULE

DAVID NORMAN GILBERT and PHILLIP STEPHEN GILBERT both of Strathfield, Company Director

#### SECOND SCHEDULE

GRY Reservations and conditions, if any, contained in the Crown Grant above referred to.

INSTRUME NATURE	ENT NUMBER	PARTICULARS	REGISTERED	Signature of Registrar General	CANCELLATION
52923 p Mortga	ge to Austra	lia and New Zealand Banking Group Limited. Registered 28-11-1985			
	TANA AND				
		마. 그 그 사이를 보고 있다. 그리고 있는 것이 되었다. 그런			
		하는 보고 있다. 그런 그런 그런 그는 보고 있는 것은 사람들이 되었다. 그런 그런 그는 그런 그는 그는 것은 그는 것을 하는 것이다. 그런 그는 것은 그런 그는 것은 것은 것은 것을 받는 것이다. [1] 그런			
		그 보고 있다. 아이들 아이들 그 것이 없는 경상에 가는 사람이 되고 있다. 그 사람들이 하는 것이 되었다. 그들은 아이들 것이 되었다. 그는 것이 없는 것이 없는 것이 없는 것이다. 그는 것이 없 하는 것이 되었다. 그 보고 있는 것이 하는 것이 되었다. 그 것이 없는 것이 되었다. 그			

NOTE: ENTRIES RULED THROUGH AND AUTHENTICATED BY THE SEAL OF THE REGISTRAR GENERAL ARE CANCELLED



# Historical Title



NEW SOUTH WALES LAND REGISTRY SERVICES - HISTORICAL SEARCH

SEARCH DATE

1/3/2021 7:32AM

FOLIO: 4/1/4501

-----

First Title(s): SEE PRIOR TITLE(S)
Prior Title(s): VOL 13901 FOL 35

Recorded	Number	Type of Instrument	C.T. Issue
9/8/1989		TITLE AUTOMATION PROJECT	LOT RECORDED FOLIO NOT CREATED
19/9/1989		CONVERTED TO COMPUTER FOLIO	FOLIO CREATED CT NOT ISSUED
10/3/2006	AC169974	NOTICE OF DEATH	EDITION 1
1/9/2018	AN678863	DEPARTMENTAL DEALING	EDITION 2 CORD ISSUED
15/9/2020	AP912711	DEPARTMENTAL DEALING	

\*\*\* END OF SEARCH \*\*\*

croydon site

PRINTED ON 1/3/2021



NEW SOUTH WALES LAND REGISTRY SERVICES - TITLE SEARCH

FOLIO: 4/1/4501

NO CERTIFICATE OF TITLE HAS ISSUED FOR THE CURRENT EDITION OF THIS FOLIO. CONTROL OF THE RIGHT TO DEAL IS HELD BY AUSTRALIA AND NEW ZEALAND BANKING GROUP LIMITED.

LAND

----

LOT 4 OF SECTION 1 IN DEPOSITED PLAN 4501

AT CROYDON

LOCAL GOVERNMENT AREA INNER WEST

PARISH OF CONCORD COUNTY OF CUMBERLAND

TITLE DIAGRAM DP4501

FIRST SCHEDULE

-----

MARIE LAHOOD

(ND AC169974)

SECOND SCHEDULE (2 NOTIFICATIONS)

\_\_\_\_\_

- 1 RESERVATIONS AND CONDITIONS IN THE CROWN GRANT(S)
- 2 W52923 MORTGAGE TO AUSTRALIA AND NEW ZEALAND BANKING GROUP LIMITED

NOTATIONS

-----

UNREGISTERED DEALINGS: NIL

\*\*\* END OF SEARCH \*\*\*

croydon site

PRINTED ON 1/3/2021

\* Any entries preceded by an asterisk do not appear on the current edition of the Certificate of Title. Warning: the information appearing under notations has not been formally recorded in the Register. InfoTrack an approved NSW Information Broker hereby certifies that the information contained in this document has been provided electronically by the Registrar General in accordance with Section 96B(2) of the Real Property Act 1900.



# Historical Title



NEW SOUTH WALES LAND REGISTRY SERVICES - HISTORICAL SEARCH

SEARCH DATE

1/3/2021 7:32AM

FOLIO: B/325356

-----

First Title(s): SEE PRIOR TITLE(S)
Prior Title(s): VOL 4396 FOL 26

Recorded	Number	Type of Insti	rument	C.T. Issue
2/9/1989		TITLE AUTOMA	FION PROJECT	LOT RECORDED FOLIO NOT CREATED
15/2/1990		CONVERTED TO	COMPUTER FOLIO	FOLIO CREATED CT NOT ISSUED
12/4/2000 12/4/2000 12/4/2000	6712146 6712147 6712148	DISCHARGE OF TRANSFER MORTGAGE	MORTGAGE	EDITION 1
18/1/2016	AK66416 AK66417 AK66418	DISCHARGE OF TRANSFER MORTGAGE	MORTGAGE	EDITION 2
1/9/2018	AN678863	DEPARTMENTAL	DEALING	EDITION 3 CORD ISSUED

\*\*\* END OF SEARCH \*\*\*

croydon site

PRINTED ON 1/3/2021

Req:Re © Off:	430290 /Doc:DL 6712147 / ice of the Registrar-Ger	'Rev:15-Apr-2 neral /Src:IN	000 /NSW LRS /Pgs:ALL FOTRACK /Ref:croydon s		14:28 /Seq:1 of 1 2147V
	Form: 97-01T		TRANSFER		<b>△   → / ∨</b> 
	Licence: LAW/0526/98		New South Wales Real Property Act 1900		
	,	Office of State	Revenue use only	NEW 50010 WE 06-03-2000	0000248306-001
	, i		·	58-03-2600 SECTION 18(3	
				DUTY	\$ *************************************
(A)	LAND TRANSFERRED If appropriate, specify the share or part transferred.	C	ERTIFICATE OF TITE	E VOLUME 4396	, FOLIO 26
	share or part transferred.			B 325 350	
(B)	LODGED BY	LTO Box	Name, Address or DX and NATIONAL AUSTRALIA		
		100	197 Prospect Highy Seven Hills NSW 2:	vav	·
		75H	45A Fax: 8825 (	0.40.4	× <i>1</i>
			REFERENCE (optional):	00FP981	Jφ
(C)	TRANSFEROR	FABBROST	TONE PTY. LIMITED a	is to one half share	e as tenant in common
(D)	acknowledges receipt of the co	l m.			
	and as regards the land specifi	ed above transfe	rs to the transferee an estate ir	i fee simple.	
(E)	Encumbrances (if applicable)	A.T.	2.	3.	
(F)	TRANSFERE	ROSANN	Ę		1/_
· »	(6713 LGA)	ROSVANN	OFFICE OF STATE REVENUE (N.S.W. TREASURY)	Street, Hunter Hil	
(G)	TW (Sheriff)	TENANCY:	1996/97 S36 ALTERATION NOTED	Andonis D	oradon'2.
(H)	We certify this dealing correct	t for the purpose	Act of the second	00. <b>DATE</b> !كَــْ	13/00
	Signed in my presence by the	transferor who i	s personally known to me.	4	STY. LIMITED A.
				In M	
	Signature o	f Witness		GRONGS	Seal Seal S
			M FABBRO	SURVER,	
	Name of Witness (B.	LOCK LETTER	S) //	. K. Sillupt	
; >	Address of		M.R. GILBERT SER	TRY Signature of	Fransferor
200			- Company		
	Signed in my presence by the	transferee who i	is personally known to me.		
	Signatura o		*************	[ ] ]	
	Signature o	1 withess	•		
	Name of Witness (B	LOCK LETTER	S)	IT	>
	••••••	f Witness		FRANCOPOMAF Signature of	
	Address of	i withess	Soli	Signature of citor for Tran	nsferee //
MI				•	21-2.00
				4 W	Y
Docum	6695 <b>-1 P.C.</b> Peni <del>Se</del> P.D. 34991326		/	, ••	

Version: 1, Version Date: 15/06/2021



NEW SOUTH WALES LAND REGISTRY SERVICES - TITLE SEARCH

FOLIO: B/325356

-----

NO CERTIFICATE OF TITLE HAS ISSUED FOR THE CURRENT EDITION OF THIS FOLIO. CONTROL OF THE RIGHT TO DEAL IS HELD BY AUSTRALIA AND NEW ZEALAND BANKING GROUP LIMITED.

LAND

----

LOT B IN DEPOSITED PLAN 325356

LOCAL GOVERNMENT AREA INNER WEST

PARISH OF CONCORD COUNTY OF CUMBERLAND

TITLE DIAGRAM DP325356

FIRST SCHEDULE

HABIB ANTHONY LAHOOD
IN 1/4 SHARE
JAMES ANTHONY LAHOOD
IN 1/4 SHARE
ANTHONY HABIB LAHOOD
IN 1/4 SHARE
GARRY HABIB LAHOOD
IN 1/4 SHARE
AS TENANTS IN COMMON

(T AK66417)

SECOND SCHEDULE (2 NOTIFICATIONS)

-----

- 1 RESERVATIONS AND CONDITIONS IN THE CROWN GRANT(S)
- 2 AK66418 MORTGAGE TO AUSTRALIA AND NEW ZEALAND BANKING GROUP LIMITED

NOTATIONS

-----

UNREGISTERED DEALINGS: NIL

\*\*\* END OF SEARCH \*\*\*

croydon site

PRINTED ON 28/2/2021

<sup>\*</sup> Any entries preceded by an asterisk do not appear on the current edition of the Certificate of Title. Warning: the information appearing under notations has not been formally recorded in the Register. InfoTrack an approved NSW Information Broker hereby certifies that the information contained in this document has been provided electronically by the Registrar General in accordance with Section 96B(2) of the Real Property Act 1900.



ABN: 36 092 724 251 Ph: 02 9099 7400 (Ph: 0412 199 304)

Level 14, 135 King Street, Sydney Sydney 2000 GPO Box 4103 Sydney NSW 2001 DX 967 Sydney

#### **Summary of Owners Report**

Address: - 612 to 624 Parramatta Road & 210 Croydon Road, Croydon

Description: - Lots A to E D.P. 23631, Lot 4 Section 1 D.P 4501 & Lot B D.P. 325356

## As regards Lot A D.P. 23631

Date of Acquisition and term held	Registered Proprietor(s) & Occupations where available	Reference to Title at Acquisition and sale
26.02.1930 (1930 to 1948)	Walter James (Gentleman)	Vol 4381 Fol 88
28.10.1948 (1948 to 1951)	James Robert Gow Prattis (Chemist)	Vol 4381 Fol 88
10.03.1951 (1951 to 1960)	Josephine Tumminello (Widow)	Vol 4381 Fol 88 Now Vol 6441 Fol 133
02.12.1960 (1960 to 1960)	Anthony Samuel Tumminello (Storekeeper) Edgar Newman Poole (Solicitor) (Section 94 Application not investigated)	Vol 6441 Fol 133
05.08.1960 (1960 to 1968)	Anthony Samuel Tumminello (Storekeeper) Mary Anne Barbuto (Married Woman) Doris Helen Toranto (Married Woman)	Vol 6441 Fol 133 Now Vol 8082 Fol's 227 to 229
11.06.1968 (1968 to 1984)	Masrio Costa Caterina Costa Vittorio Costa Maria Costa	Vol 8082 Fol's 227 to 229 Now Vol 10863 Fol 230
29.05.1984 (1984 to 1986)	Rex Keys Andrews Faye Germaine Andrews	Vol 10863 Fol 230
15.09.1986 (1986 to date)	# Conque Pty Limited	Vol 10863 Fol 230 Now A/23631

1

## # Denotes current registered proprietor

#### Leases, excluding premises: -

Various leases were found from 20.07.1994 that have since expired, not investigated.

#### Easements: -

- 10.03.1951 (F 432123) Right of Carriageway
- 10.03.1951 (F 432123) Cross Easements for support

Email: mark.groll@infotrack.com.au



**ABN: 36 092 724 251 Ph: 02 9099 7400** (Ph: 0412 199 304)

Level 14, 135 King Street, Sydney Sydney 2000 GPO Box 4103 Sydney NSW 2001 DX 967 Sydney

# As regards Lot B D.P. 23631

Date of Acquisition and term held	Registered Proprietor(s) & Occupations where available	Reference to Title at Acquisition and sale
26.02.1930 (1930 to 1948)	Walter James (Gentleman)	Vol 4381 Fol 88
28.10.1948 (1948 to 1951)	James Robert Gow Prattis (Chemist)	Vol 4381 Fol 88
03.10.1951 (1951 to 1977)	Evan Carroll Toyer (Grocer)	Vol 4381 Fol 88 Now Vol 6563 Fol 220
10.06.1977 (1977 to 1978)	Dudley Norman Schwerdt (Shopkeeper) Sonia Ileana Schwerdt (Married Woman)	Vol 6563 Fol 220
06.12.1978 (1978 to 2001)	Xavier Kai Cheong Choi (Merchant) Annie Wai See Choi (Married Woman)	Vol 6563 Fol 220 Now B/23631
15.05.2001 (2001 to 2008)	Annie Wai See Choi (Widow)	B/23631
13.08.2008 (2008 to date)	# Blistex Pty Ltd	B/23631

## # Denotes current registered proprietor

## Leases, excluding premises: -

- 02.08.1988 to Chung Wing Kan, Chung Lin Chun & Leung Hei Ming expires 03.07.1991, also 3 year option.
   02.06.1989 Transfer to Shu Kueng Wong & Khamphong Phounsavan.
- 20.09.1996 (2476983), expired, not investigated.

#### Easements: -

- 10.03.1951 (F 432123) Cross Easements for support
- 03.10.1951 (F 577802) Right of Carriageway
- 03.10.1951 (F 577802) Cross Easements for support

## As regards Lot C D.P. 23631

Date of Acquisition and term held	Registered Proprietor(s) & Occupations where available	Reference to Title at Acquisition and sale
26.02.1930 (1930 to 1948)	Walter James (Gentleman)	Vol 4381 Fol 88
28.10.1948 (1948 to 1959)	James Robert Gow Prattis (Chemist)	Vol 4381 Fol 88
05.08.1959 (1959 to 1976)	John Glennan Cunneen (Chemist)	Vol 4381 Fol 88 Now Vol 7837 Fol 232
12.10.1976 (1976 to 1976)	Lola Joan Cunneen (Widow) (Transmission Application not investigated)	Vol 7837 Fol 232
23.11.1976 (1976 to 1977)	Robert Allan Oliver (Newsagent) Robin Elizabeth Helene Oliver (Married Woman)	Vol 7837 Fol 232
11.10.1977 (1977 to 1988)	Sung Yiet Ming (Shopkeeper)	Vol 7837 Fol 232



**ABN: 36 092 724 251 Ph: 02 9099 7400** (Ph: 0412 199 304)

Level 14, 135 King Street, Sydney Sydney 2000 GPO Box 4103 Sydney NSW 2001 DX 967 Sydney

## Continued as regards Lot C D.P. 23631

Date of Acquisition and term held	Registered Proprietor(s) & Occupations where available	Reference to Title at Acquisition and sale
27.04.1988 (1988 to 2000)	Margaret Sung	Vol 7837 Fol 232 Now C/23631
17.11.2000 (2000 to 2004)	Thong Dong Ngo Li Xin Ni	C/23631
15.12.2004 (2004 to date)	# En Zhi Zhou	C/23631

## # Denotes current registered proprietor

## Leases, excluding premises: -

- 17.10.1985 to Graham Neville Bruin & Alice Bruin expires 17.10.1985.
- Various leases were found from 07.09.1990 that have since expired, not investigated.

# Easements: -

- 03.10.1951 (F 577802) Cross Easements for support
- 01.09.1953 (F 929332) Right of Carriageway
- 05.08.1956 (H 288540) Cross Easements for support

#### As regards Lot D D.P. 23631

Date of Acquisition and term held	Registered Proprietor(s) & Occupations where available	Reference to Title at Acquisition and sale
26.02.1930 (1930 to 1948)	Walter James (Gentleman)	Vol 4381 Fol 88
28.10.1948 (1948 to 1974)	James Robert Gow Prattis (Chemist)	Vol 4381 Fol 88 Now Vol 12524 Fol 87
17.05.1976 (1976 to 1987)	Reginald Sidney Laming (Motor Trader)	Vol 12524 Fol 87
23.04.1987 (1987 to 1988)	Robert Alesso Rosa Alesso	Vol 12524 Fol 87
09.03.1988 (1988 to 1988)	Chi Cheng Lu Kay Low	Vol 12524 Fol 87
12.04.1988 (1988 to 1991)	Nam San Thng	Vol 12524 Fol 87 Now D/23631
03.12.1991 (1991 to 1997)	Cho Tak Wu Wai Yi Lo	D/23631
25.08.1997 (1997 to 1998)	Evelyn Tsui Hoon Tan Thomas Kwok Yin Lee	D/23631
16.04.1998 (2998 to 2013)	Christos Koukoutas	D/23631
05.08.2013 (2013 to 2016)	St Peters Developments Pty Ltd	D/23631
04.03.2016 (2016 to 2017)	Antoine Rachwan Lina Rashwan	D/23631



ABN: 36 092 724 251 Ph: 02 9099 7400 (Ph: 0412 199 304)

Level 14, 135 King Street, Sydney Sydney 2000 GPO Box 4103 Sydney NSW 2001 DX 967 Sydney

#### Continued as regards Lot D D.P. 23631

Date of Acquisition and term held	Registered Proprietor(s) & Occupations where available	Reference to Title at Acquisition and sale
28.11.2017 (2017 to date)	# Habib Lahood	D/23631

## # Denotes current registered proprietor

Leases, excluding premises: - NIL

#### Easements: -

- 03.10.1951 (F 577802) Right of Carriageway
- 01.09.1953 (F 929332) Right of Carriageway
- 05.08.1956 (H 288540) Cross Easements for support

#### As regards Lot E D.P. 23631

Date of Acquisition and term held	Registered Proprietor(s) & Occupations where available	Reference to Title at Acquisition and sale
26.02.1930 (1930 to 1948)	Walter James (Gentleman)	Vol 4381 Fol 88
28.10.1948 (1948 to 1953)	James Robert Gow Prattis (Chemist)	Vol 4381 Fol 88
01.09.1953 (1953 to 1971)	Mavis Amelia Dorothy Feeney (Married Woman)	Vol 4381 Fol 88 Now Vol 6733 Fol 248
26.02.1971 (1971 to 1996)	Reginald Sidney Laming	Vol 6733 Fol 248 Now E/23631
06.02.1996 (1996 to date)	# Habib Anthony Lahood # James Anthony Lahood	E/23631

4

# # Denotes current registered proprietor

Leases and Easements: - NIL

Email: mark.groll@infotrack.com.au



**ABN: 36 092 724 251 Ph: 02 9099 7400** (Ph: 0412 199 304)

Level 14, 135 King Street, Sydney Sydney 2000 GPO Box 4103 Sydney NSW 2001 DX 967 Sydney

# As regards Lot 4 Section 1 D.P. 4501

Date of Acquisition and term held	Registered Proprietor(s) & Occupations where available	Reference to Title at Acquisition and sale
10.04.1913 (1913 to 1958)	Arthur Frederick Smith (Warehouseman) (Transmission Application not investigated)	Vol 1790 Fol 75
30.10.1058 (1958 to 1970)	Lily Louisa Smith (Widow) (Section 94 Application not investigated)	Vol 1790 Fol 75
14.09.1970 (1970 to 1976)	R.C. Phillips Properties Pty Limited	Vol 1790 Fol 75
23.03.1976 (1976 to 1978)	Trader Horn Motors Pty Limited	Vol 1790 Fol 75
29.09.1978 (1978 to 1979)	Richard Arthur Swann (Company Director) Brian Peter Bradshaw (Company Director)	Vol 1790 Fol 75
28.05.1979 (1979 to 1983)	David Norman Gilbert (Company Director) Phillip Stephen Gilbert (Company Director)	Vol 1790 Fol 75 Now Vol 13901 Fol 35
16.12.1983 (1983 to 2006)	Antonio Habib Lahood Marie Lahood	Vol 13901 Fol 35 Now 4/1/4501
10.03.2006 (2006 to date)	# Marie Lahood	4/1/4501

# # Denotes current registered proprietor

Leases and Easements: - NIL

## As regards Lot B D.P. 325356

Date of Acquisition and term held	Registered Proprietor(s) & Occupations where available	Reference to Title at Acquisition and sale
11.04.1930 (1930 to 1965)	Edmund James Hookway (Engineer)	Vol 4396 Fol 26
27.08.1965 (1965 to 1972)	Sophie Hookway (Widow) (Section 94 Application not investigated)	Vol 4396 Fol 26
14.02.1972 (1972 to 1972)	Ermyn Winifred Krippner (Married Woman) (Section 93 Application not investigated)	Vol 4396 Fol 26
02.11.1972 (1972 to 1985)	Raymond Ward (Motor Dealer) Now Raymond Steve Ward	Vol 4396 Fol 26
21.08.1985 (1985 to 1989)	Mark Anthony Betar	Vol 4396 Fol 26
07.07.1989 (1989 to 2000)	Antonio Donadon Fabbrostone Pty Limited	Vol 4396 Fol 26 Now B/325356
12.04.2000 (2000 to 2016)	Antonio Donadon Rosanne Donadon	B/325356



**ABN: 36 092 724 251 Ph: 02 9099 7400** (Ph: 0412 199 304)

Continued ass regards Lot B D.P. 325356

Level 14, 135 King Street, Sydney Sydney 2000 GPO Box 4103 Sydney NSW 2001 DX 967 Sydney

Date of Acquisition and term held	Registered Proprietor(s) & Occupations where available	Reference to Title at Acquisition and sale
	# Habib Anthony Lahood	
12.01.2016	# James Anthony Lahood	B/325356
(2016 to date)	# Anthony Habib Lahood	
, ,	# Garry Habib Lahood	

## # Denotes current registered proprietors

Leases and Easements: - NIL

Yours Sincerely Mark Groll 1 March 2021

# Appendix D

Historical Aerial Photographs





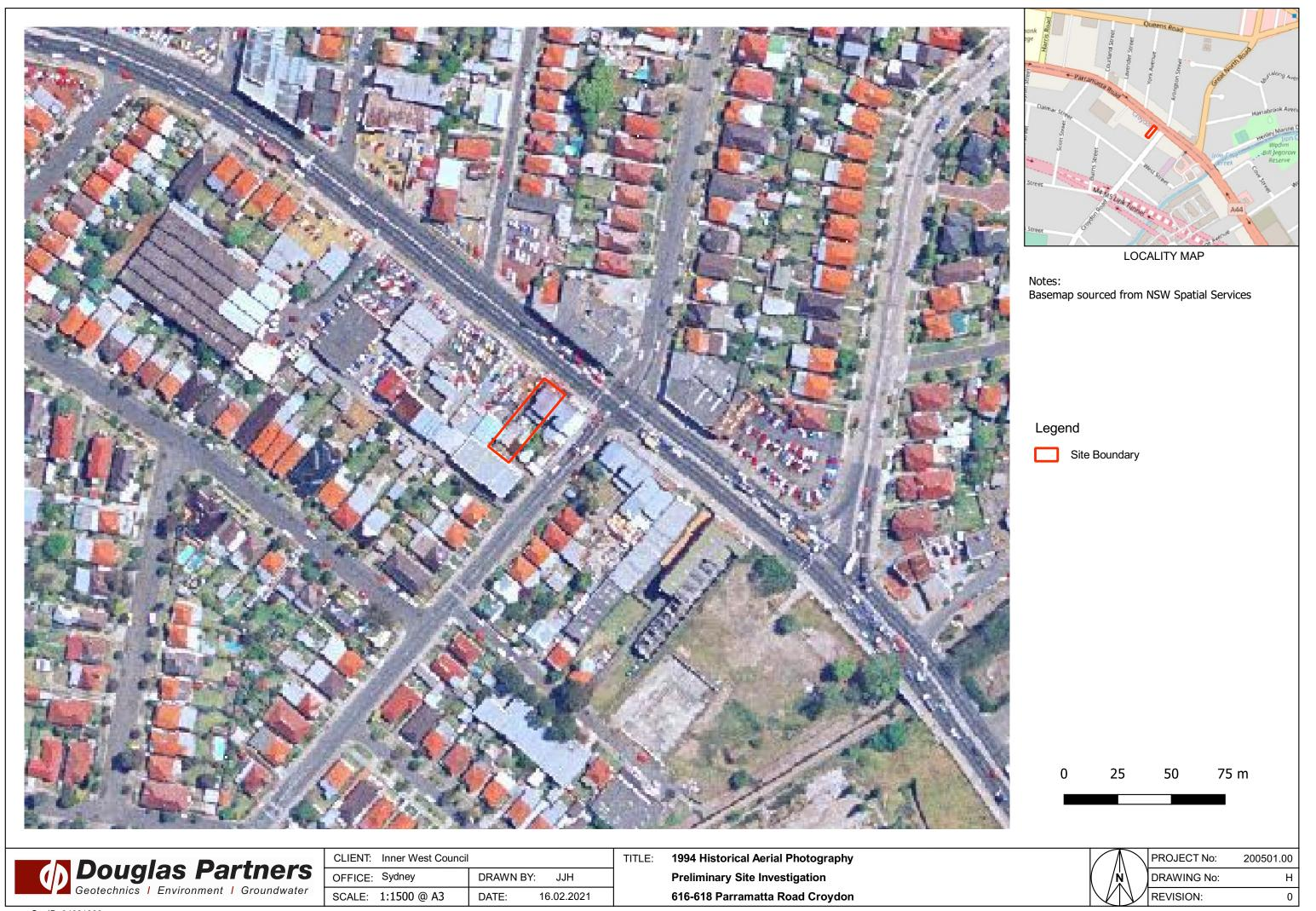














OFFICE: Sydney

SCALE: 1:1500 @ A3

DRAWN BY:

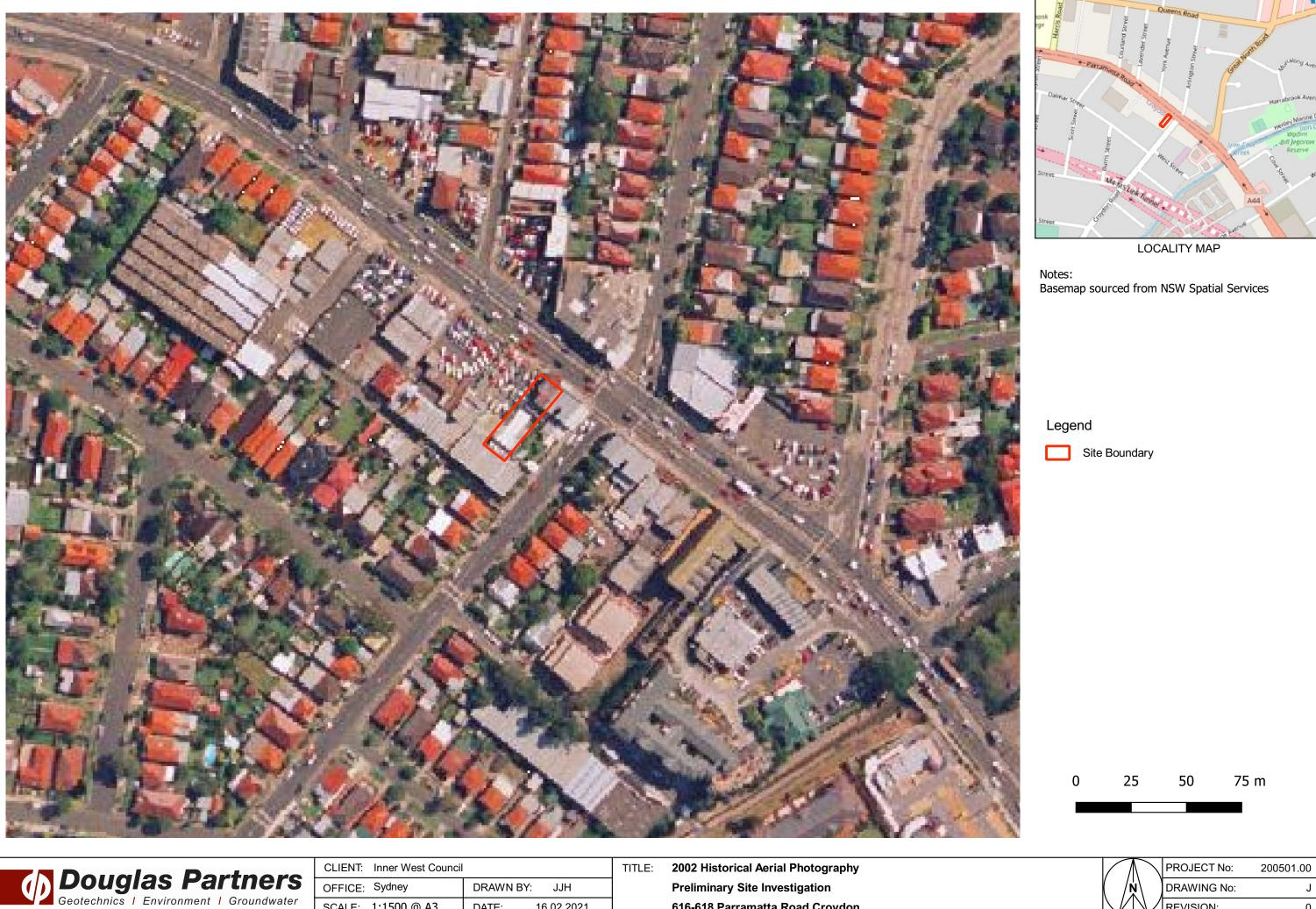
DATE:

JJH

16.02.2021

**Preliminary Site Investigation** 616-618 Parramatta Road Croydon

200501.00 DRAWING No: REVISION:

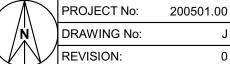


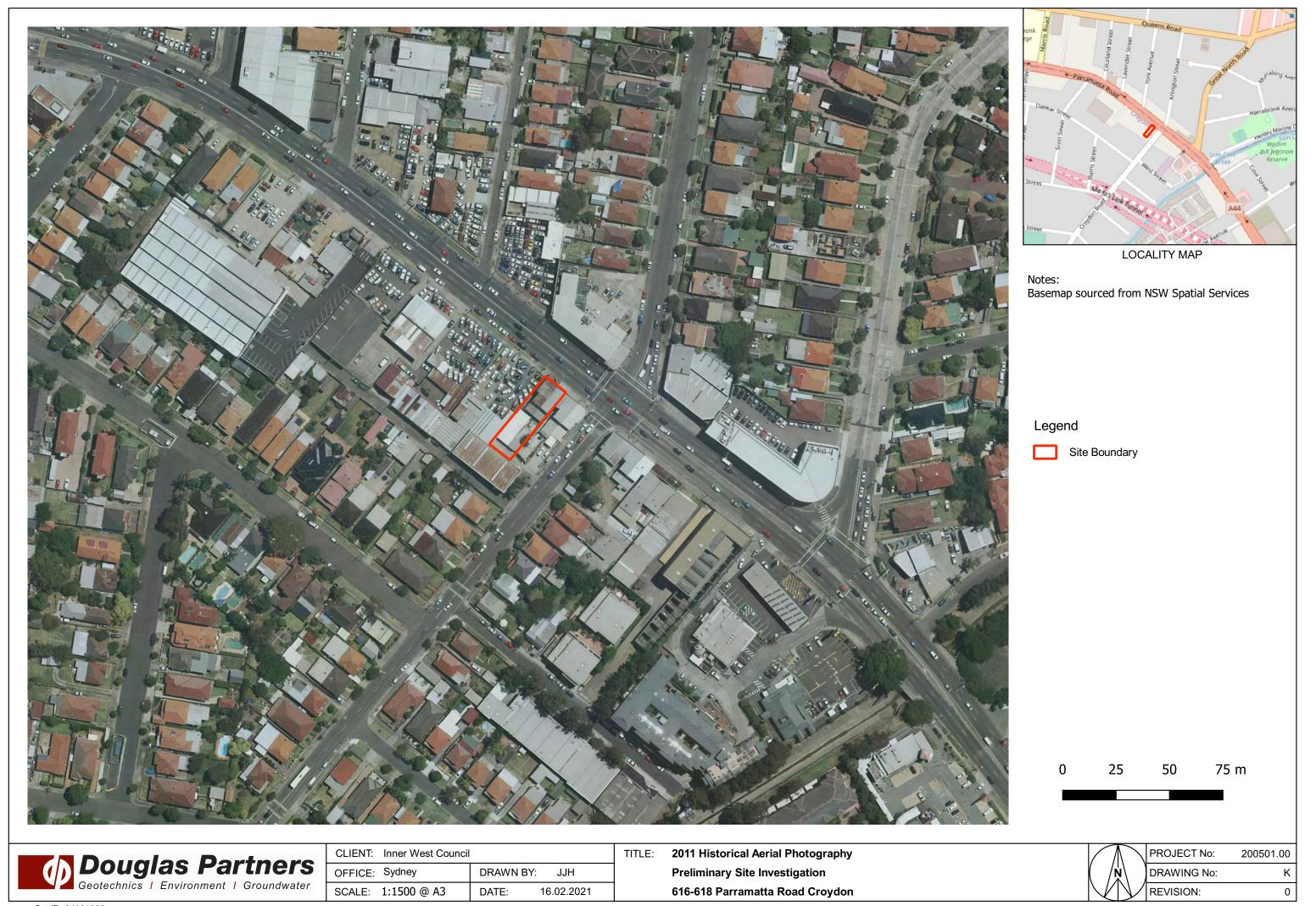
SCALE: 1:1500 @ A3

DATE:

16.02.2021

**Preliminary Site Investigation** 616-618 Parramatta Road Croydon





# Appendix E

Planning Records and Public Registers Search Results



# PLANNING CERTIFICATE

# **UNDER SECTION 10.7 ENVIRONMENTAL PLANNING AND ASSESSMENT ACT, 1979**

Cert. No.: PCT/2021/3710

Fee: \$133.00

**Application Date:** 14 February 2021 **Issued Date:** 14 February 2021 **Applicant's Reference:** PRCUTS15

Applicant		Owner (as recorded by Council)	
Name:	Katie Miles	Name:	Mr E Z Zhou
Address:	Staff 7-15 Wetherill St LEICHHARDT NSW 2040		
Email:	katie.miles@innerwest.nsw.gov.au		
Phone:	InsertMobilePhoneHer		

Subject property address	Legal description	
Street address: 616 Parramatta Road CROY NSW 2132	DON Lot C DP 23631	

# Information provided pursuant to Section 10.7(2) of the EP&A Act

In accordance with the requirements of section 10.7(2) of the *Environmental Planning and Assessment Act 1979*, the following prescribed matters relate to the land at the date of this certificate.

# 1. Names of relevant planning instruments and DCPs

In accordance with Section 1 (1) & (2) of Schedule 4 of the *Environmental Planning and Assessments Regulations 2000*, the following is a list of State Environmental Planning Policies (SEPPs) & proposed SEPPs that may apply to the carrying out of development on the land:

- State Environmental Planning Policy No.19 Bushland in Urban Areas
- State Environmental Planning Policy No. 21 Caravan Parks
- State Environmental Planning Policy No. 33 Hazardous and Offensive Development
- State Environmental Planning Policy No. 55 Remediation of Land
- State Environmental Planning Policy No. 64 Advertising and Signage
- State Environmental Planning Policy No. 65 Design Quality of Residential Apartment Development
- State Environmental Planning Policy No. 70 Affordable Housing (Revised Schemes)
- State Environmental Planning Policy (Affordable Rental Housing) 2009
- State Environmental Planning Policy (Building Sustainability Index: BASIX) 2004
- State Environmental Planning Policy (Educational Establishments and Child Care Facilities) 2017
- State Environmental Planning Policy (Exempt and Complying Development Codes) 2008
- State Environmental Planning Policy (Housing for Seniors or People with a Disability) 2004
- State Environmental Planning Policy (Infrastructure) 2007
- State Environmental Planning Policy (Mining, Petroleum Production and Extractive Industries) 2007
- State Environmental Planning Policy (State and Regional Development) 2011
- State Environmental Planning Policy (Miscellaneous Consent Provisions) 2007
- State Environmental Planning Policy (Vegetation in Non-Rural Areas) 2017
- State Environmental Planning Policy (Primary Production and Rural Development) 2019
- State Environmental Planning Policy (COVID-19 Response) 2020
- Sydney Regional Environmental Plan (Sydney Harbour Catchment) 2005
- Draft State Environmental Planning Policy (Environment) 2017
- Draft State Environmental Planning Policy (Remediation of Land) 2017
- Draft State Environmental Planning Policy (Short-term Rental Accommodation) 2019
- Draft Housing Diversity State Environmental Planning Policy 2020

Note: As part of improvements to simplify the State's planning system, as of 1 July 2009, regional environmental plans (REPs) are no longer part of the hierarchy of environmental planning instruments in NSW. All existing REPs are now deemed State environmental planning policies (SEPPs). Any enquiries regarding these State Planning Policies should be directed to the Department of Planning and Environment. Find contact details on the Department's website at http://www.planning.nsw.gov.au

In accordance with Section 1 (1) of Schedule 4 of the *Environmental Planning and Assessments Regulations 2000*, the following Local Environmental Plan applies to the land:

Ashfield Local Environmental Plan 2013

In accordance with Section 1 (2) of Schedule 4 of the *Environmental Planning and Assessments Regulations 2000*, the following proposed Local Environmental Plan(s) applies to the land. The following proposed Local Environmental Plan has been the subject of community consultation or has been placed on public exhibition:

Draft Inner West Local Environment Plan 2020

In accordance with Section 1 (3) of Schedule 4 of the *Environmental Planning and Assessments Regulations 2000*, The following Development Control Plan applies to the land:

 Inner West Comprehensive Development Control Plan 2016 for Ashbury, Ashfield, Croydon, Croydon Park, Haberfield, Hurlstone Park and Summer Hill

Page **2** of **12** 

# 2. Zoning and land use under relevant environmental planning instruments referred to in clause 1 (other than a SEPP or proposed SEPP)

#### **Ashfield Local Environmental Plan 2013**

#### Zone B6 Enterprise Corridor

#### 1 Objectives of zone

- To promote businesses along main roads and to encourage a mix of compatible uses.
- To provide a range of employment uses (including business, office, retail and light industrial uses).
- To maintain the economic strength of centres by limiting retailing activity.

#### 2 Permitted without consent

Home occupations

#### 3 Permitted with consent

Business identification signs; Business premises; Community facilities; Garden centres; Hardware and building supplies; Hotel or motel accommodation; Kiosks; Landscaping material supplies; Light industries; Markets; Oyster aquaculture; Passenger transport facilities; Plant nurseries; Pubs; Roads; Shops; Specialised retail premises; Tankbased aquaculture; Timber yards; Vehicle sales or hire premises; Warehouse or distribution centres; Water recycling facilities; Any other development not specified in item 2 or 4

#### 4 Prohibited

Agriculture; Air transport facilities; Airstrips; Animal boarding or training establishments; Biosolids treatment facilities; Boat launching ramps; Boat sheds; Camping grounds; Caravan parks; Cemeteries; Charter and tourism boating facilities; Correctional centres; Crematoria; Depots; Eco-tourist facilities; Electricity generating works; Environmental facilities; Exhibition homes; Exhibition villages; Extractive industries; Farm buildings; Forestry; Freight transport facilities; Heavy industrial storage establishments; Helipads; Highway service centres; Home occupations (sex services); Industries; Jetties; Marinas; Mooring pens; Moorings; Open cut mining; Pond-based aquaculture; Recreation facilities (major); Residential accommodation; Resource recovery facilities; Restricted premises; Retail premises; Rural industries; Sewage treatment plants; Sex services premises; Signage; Transport depots; Truck depots; Vehicle body repair workshops; Waste disposal facilities; Water recreation structures; Water supply systems

#### **Draft Inner West Local Environmental Plan 2020**

#### **Proposed Zone B6 Business Park**

#### 1 Objectives of zone

- To promote businesses along main roads and to encourage a mix of compatible uses.
- To provide a range of employment uses (including business, office, retail and light industrial uses).
- To maintain the economic strength of centres by limiting retailing activity.
- To encourage urban services and other development types requiring large floor areas.
- To enhance the visual appearance of the area by ensuring new development achieves high architectural, urban design and landscape standards.

#### 2 Permitted without consent

Home occupations

#### 3 Permitted with consent

Business premises; Community facilities; Entertainment facilities; Food and drink premises; Garden centres; Hardware and building supplies; Hotel or motel accommodation; Industrial retail outlets; Kiosks; Landscaping material supplies; Light industries; Markets; Neighbourhood shops; Office premises; Oyster aquaculture; Passenger transport facilities; Plant nurseries; Pubs; Registered Clubs; Resource recovery facilities; Roads; Self storage units; Service stations; Specialised retail premises; Tank-based aquaculture; Vehicle sales or hire premises; Warehouse or distribution centres; Wharf or boating facilities; Any other development not specified in item 2 or 4

#### 4 Prohibited

Agriculture; Air transport facilities; Airstrips; Biosolids treatment facilities: Boat launching ramps; Boat sheds; Camping grounds; Caravan parks; Cellar door premises; Cemeteries; Charter and tourism boating facilities; Commercial premises; Correctional centres; Eco-tourist facilities; Electricity generating works; Environmental facilities; Exhibition homes; Exhibition villages; Extractive industries; Farm buildings; Forestry; Freight transport facilities; Heavy industries; Heavy industries; Heavy industries; Helipads; Highway service centres; Home occupations (Sex Services); Industries; Jetties; Marinas; Mooring pens; Moorings; Open cut mining; Pond-based aquaculture; Port facilities; Recreation facilities (major); Residential accommodation; Resource Recovery facilities; Restricted premises; Retail

Page **3** of **12** 

# 2. Zoning and land use under relevant environmental planning instruments referred to in clause 1 (other than a SEPP or proposed SEPP)

premises; Road side stalls; Rural industries; Rural supplies; Sewage treatment plants; Storage premises; Tourist and visitor accommodation; Transport depots; Truck depots; Waste disposal facilities; Water recreation structures; Water supply systems

Whether any development standards applying to the land fix minimum land dimensions for the erection of a dwelling-house on the land, and if so, the minimum land dimensions so fixed: **NO** 

Whether the land includes or comprises critical habitat: NO

Whether the land is in a conservation area (however described): NO

Whether an item of environmental heritage (however described) is situation on the land: NO

# 2A. Zoning and land use under State Environmental Planning Policy (Sydney Region Growth Centres) 2006

The land IS NOT land to which State Environmental Planning Policy (Sydney Region Growth Centres) 2006 applies.

Note: In accordance with 2A of Schedule 4 of the *Environmental Planning and Assessment Regulation 2000*, *State Environmental Planning Policy (Sydney Region Growth Centres) 2006* **DOES NOT** apply to any land in the Inner West Council.

Page **4** of **12** 

# 3. Complying Development - State Environmental Planning Policy (Exempt and Complying Development Codes) 2008

#### **Housing Code**

#### YES

Complying Development under State Environmental Planning Policy (Exempt and Complying Development Codes) 2008 may be carried out on this land subject to an assessment of compliance with the requirements of the SEPP.

#### **Inland Code**

NO, the Inland Code does not apply to land within the Inner West Local Government Area.

#### Low Rise Medium Density Housing Code

#### YES

Complying Development under State Environmental Planning Policy (Exempt and Complying Development Codes) 2008 may be carried out on this land subject to an assessment of compliance with the requirements of the SEPP.

#### **Rural Housing Code**

NO, the Rural Housing Code does not apply to land within the Inner West Local Government Area.

#### **Greenfield Housing Code**

NO, the Greenfield Housing Code does not apply to land within the Inner West Local Government Area.

#### Commercial and Industrial (New Buildings and Additions) Code

#### YES

Complying Development under State Environmental Planning Policy (Exempt and Complying Development Codes) 2008 may be carried out on this land subject to an assessment of compliance with the requirements of the SEPP.

## **Housing Alterations Code**

#### YES

Complying Development under State Environmental Planning Policy (Exempt and Complying Development Codes) 2008 may be carried out on this land subject to an assessment of compliance with the requirements of the SEPP.

#### **General Development Code**

#### YES

Complying Development under State Environmental Planning Policy (Exempt and Complying Development Codes) 2008 may be carried out on this land subject to an assessment of compliance with the requirements of the SEPP.

#### Commercial and Industrial Alterations Code

#### YES

Complying Development under State Environmental Planning Policy (Exempt and Complying Development Codes) 2008 may be carried out on this land subject to an assessment of compliance with the requirements of the SEPP.

#### **Container Recycling Code**

#### YES

Complying Development under State Environmental Planning Policy (Exempt and Complying Development Codes) 2008 may be carried out on this land subject to an assessment of compliance with the requirements of the SEPP.

#### **Subdivisions Code**

#### YES

Complying Development under State Environmental Planning Policy (Exempt and Complying Development Codes) 2008 may be carried out on this land subject to an assessment of compliance with the requirements of the SEPP.

Page **5** of **12** 

# **Demolition Code**

#### YES

Complying Development under *State Environmental Planning Policy (Exempt and Complying Development Codes) 2008* may be carried out on this land subject to an assessment of compliance with the requirements of the SEPP.

# **Fire Safety Code**

#### YES

Complying Development under State Environmental Planning Policy (Exempt and Complying Development Codes) 2008 may be carried out on this land subject to an assessment of compliance with the requirements of the SEPP.



# 4B Annual charges under Local Government Act 1993 for coastal protection services that relate to existing coastal protection works

Whether the owner (or any previous owner) of the land has consented in writing to the land being subject to annual charges under section 496B of the *Local Government Act 1993* for coastal protection services that relate to existing coastal protection works (within the meaning of section 553B of that Act).

The land IS NOT subject to any annual charges under Section 496B of the Local Government Act 1993.

**Note.** "Existing coastal protection works" are works to reduce the impact of coastal hazards on land (such as seawalls, revetments, groynes and beach nourishment) that existed before the commencement of section 553B of the *Local Government Act 1993*.

#### 5. Mine subsidence

Whether or not the land is proclaimed to be a mine subsidence district within the meaning of the Coal Mine Compensation Act 2017: NO

# 6. Road widening and road realignment

Whether or not the land is affected by any road widening or road realignment under:

- (a) Division 2 of Part 3 of the Roads Act 1993, or
- (b) any environmental planning instrument, or
- (c) any resolution of the council.

The land IS NOT affected by a road widening or road realignment.

because of the likelihood of:	sted by a policy adopted by the Council that restricts the development of the land
Land Slip	NO
Bushfire	NO
Tidal Inundation	NO
Subsidence	NO
Acid Sulphate Soils	NO
the express purpose of its adopthat restricts the development of	YES. Council has adopted a policy which may restrict the development of the land if the potential for the risk of land contamination exists. This policy is the Comprehensive Inner West DCP 2016 for Ashbury, Ashfield, Croydon, Croydon Park, Haberfield, Hurlstone Park and Summer Hill refer to Section A14 Contaminated Land in Ashfield. Persons relying on this certificate should refer to this Development Control Plan to satisfy themselves that the land is suitable for the intended use.  Steed by a policy adopted by any other public authority and notified to the Council for the land because of the likelihood of:
Land Slip	NO
Bushfire	NO
Tidal Inundation	NO
Subsidence	NO
Acid Sulphate Soils	NO
Any Other Risk (Other than Flooding)	NO

# 7A. Flood related development controls information

Page **7** of **12** 

(1) Whether or not development on the land or part of the land for the purposes of dwelling houses, dual occupancies, multi dwelling housing or residential flat buildings (not including development for the purposes of group homes or seniors housing) is subject to flood related development controls:

#### NO.

(2) Whether or not development on the land or part of the land for any other purpose is subject to flood related development controls:

#### NO.

(3) Words and expressions in this clause have the same meanings as in the instrument set out in the Schedule to the Standard Instrument (Local Environmental Plans) Order 2006.

# 8. Land reserved for acquisition

Whether or not any environmental planning instrument or proposed environmental planning instrument referred to in Item 1 makes provision in relation to the acquisition of the land by a public authority, as referred to in section 3.15 of the Act:

The land **IS NOT** reserved, in part or whole, for acquisition by a public authority, as referred to in section 3.15 of the *Environmental Planning and Assessment Act 1979*.

# 9. Contributions plans

The name of each contributions plan applying to the land:

Ashfield Section 94 and Ashfield Section 94A Contributions Plans

Note: The former Section 94 and 94A Development Contributions Plans are now known as Section 7.11 and Section 7.12 Local Infrastructure Contribution Plans under the *Environmental Planning and Assessment Act 1979*.

# 9A. Biodiversity certified land

If the land is biodiversity certified land (within the meaning of Part 8 of the *Biodiversity Conservation Act 2016*) a statement to that effect.

The land IS NOT biodiversity certified land as defined under Part 8 of the Biodiversity Conservation Act 2016.

Note: Biodiversity certified land includes land certified under Part 7AA of the *Threatened Species Conservation Act 1995* that is taken to be certified under Part 8 of the *Biodiversity Conservation Act 2016*.

# 10. Biodiversity stewardship sites

If the land is a biodiversity stewardship site under a biodiversity stewardship agreement under Part 5 of the *Biodiversity Conservation Act 2016*, a statement to that effect (but only if the council has been notified of the existence of the agreement by the Chief Executive of the Office of Environment and Heritage).

The land **IS NOT** biodiversity stewardship site under a biodiversity stewardship agreement under Part 5 of the *Biodiversity Conservation Act 2016*.

Note: Biodiversity stewardship agreements include biobanking agreements under Part 7A of the *Threatened Species Conservation Act 1995* that are taken to be biodiversity stewardship agreements under Part 5 of the *Biodiversity Conservation Act 2016*.

# 10A. Native vegetation clearing set asides

If the land contains a set aside area under section 60ZC of the *Local Land Services Act 2013*, a statement to that effect (but only if the council has been notified of the existence of the set aside area by Local Land Services or it is registered in the public register under that section).

There are NO set asides areas on the land under section 60ZC of the Local Land Services Act 2013.

Page **8** of **12** 

# 11. Bush fire prone land

If any of the land is bush fire prone land (as defined in section 4.14 of the Act), a statement that all or, as the case may be, some of the land is bush fire prone land.

The land IS NOT bush fire prone land as defined under the Environmental Planning and Assessment Act, 1979.

# 12. Property vegetation plans

If the land is land to which a property vegetation plan under the *Native Vegetation Act 2003* applies, a statement to that effect (but only if the council has been notified of the existence of the plan by the person or body that approved the plan under that Act).

The land DOES NOT have an applicable property vegetation plan under the Native Vegetation Act 2003.

# 13. Orders under Tree (Disputes Between Neighbours) Act 2006

Whether an order has been made under the *Trees (Disputes Between Neighbours) Act 2006* to carry out work in relation to a tree on the land (but only if the Council has been notified of the order):

An order HAS NOT been made under the Trees (Disputes Between Neighbours) Act 2006.

#### 14. Directions under Part 3A

If there is a direction by the Minister in force under section 75P (2) (c1) of the Act that a provision of an environmental planning instrument prohibiting or restricting the carrying out of a project or a stage of a project on the land under Part 4 of the Act does not have effect, a statement to that effect identifying the provision that does not have effect.

There **IS NOT** a direction by the Minister in force under section 75P (2) (c1) of the *Environmental Planning and Assessment Act 1979* that a provision of an environmental planning instrument prohibiting or restricting the carrying out of a project or a stage of a project on the land under Part 4 of the Act does not have effect.

Note: Developments may no longer be lodged under Part 3A of the Act and must now be processed via the State Significant pathways of Part 4.7 for State Significant Development and Part 5.2 for State Significant Infrastructure.

# 15. Site compatibility certificates and conditions for seniors housing

State Environmental Planning Policy (Housing for Seniors or People with a Disability) 2004 DOES apply to this land.

There **IS NOT** a current site compatibility (of which the Council is aware), issued under clause 25 of *State Environmental Planning Policy (Housing for Seniors or People with a Disability) 2004* in respect of proposed development on the land.

# 16. Site compatibility certificates for infrastructure, schools or TAFE establishments

There **IS NOT** a valid site compatibility certificate (of which Council is aware) issued under clause 19 of *State Environmental Planning Policy (Infrastructure)* 2007 in respect of proposed development on the land.

There **IS NOT** a valid site compatibility certificate (of which Council is aware) issued under clause 15 of *State Environmental Planning Policy (Educational Establishments and Child Care Facilities) 2017* in respect of proposed development on the land.

# 17. Site compatibility certificates for affordable rental housing

There **IS NOT** a valid site compatibility certificate (of which the Council is aware), issued under clause 37 of *State Environmental Planning Policy (Affordable Rental Housing) 2009* in respect of proposed development on the land.

## 18. Paper subdivision information

- (1) There **IS NOT** any development plan adopted by a relevant authority that applies to the land or that is proposed to be subject to a consent ballot.
- (2) There IS NOT any subdivision order that applies to the land.
- (3) Words and expressions used in this clause have the same meaning as they have in Part 16C of the *Environmental Planning and Assessment Regulation 2000*.

Page **9** of **12** 

#### 19. Site verification certificates

A statement of whether there is a current site verification certificate, of which council is aware, in respect of the land and, if there is a certificate, the statement is to include:

a) the matter certified by the certificate, and

**Note:** A site verification certificate sets out the Director-General's opinion as to whether the land concerned is or is not biophysical strategic agricultural land or critical industry cluster land – see Division 3 of Part 4AA of the *State Environmental Planning Policy (Mining, Petroleum Production and Extractive Industries) 2007.* 

- a) the date on which the certificate ceases to be current (if any), and
- b) that a copy may be obtained from the head office of the Department

There IS NOT a current site verification certificate, of which the Council is aware, in respect of the land.

#### 20. Loose-fill asbestos insulation

If the land includes any residential premises (within the meaning of Division 1A of Part 8 of the *Home Building Act 1989*) that are listed on the register that is required to be maintained under that Division, a statement to that effect.

Council **IS NOT** aware of whether the land includes residential premises listed on the register maintained under Division 1A of Part 8 of the *Home Building Act 1989*).

# 21. Affected building notices and building product rectification orders

(1) A statement of whether there is any affected building notice of which the council is aware that is in force in respect of the land.

#### NO

- (2) A statement of:
  - a. Whether there is any building rectification order of which the council is aware that is in force in respect of the land and has not been fully complied with:
  - Whether any notice of intention to make a building product rectification order of which the council is aware has been given in respect of the land and is outstanding:
     NO
- (3) In this clause:

Affected building notice has the same meaning as in part 4 of the Building Products (Safety) Act 2017.

Building product rectification order has the same meaning as in the Building Products (Safety) Act 2017.

**Note.** the following matters are prescribed by section 59 (2) of the *Contaminated Land Management Act 1997* as additional matters to be specified in a planning certificate:

(a) that the land to which the certificate relates is significantly contaminated land within the meaning of that Act – if the land (or part of the land) is significantly contaminated land at the date when the certificate is issued,

#### NO

(b) that the land to which the certificate relates is subject to a management order within the meaning of the Act – if it is subject to such an order at the date when the certificate issued,

#### NO

(c) that the land to which the certificate relates is the subject of an approved voluntary management proposal within the meaning of the Act – if it is the subject of such an approved proposal at the date when the certificate is issued,

#### NC

(d) that the land to which the certificate relates is subject to an ongoing maintenance order within the meaning of the Act – if it is subject to such an order at the date when the certificate is issued,

#### NO

(e) that the that the land to which the certificate relates is the subject of a site audit statement within the meaning of the Act - if a copy of such a statement has been provided at any time to the local authority issuing the certificate.

#### NO

Page **10** of **12** 

# THE FOLLOWING INFORMATION IS PROVIDED PURSUANT TO SECTION 10.7(5) OF THE ENVIRONMENTAL PLANNING AND ASSESSMENT ACT, 1979.

# **Boarding House**

This property is **NOT** registered with Council as a boarding house. Nevertheless the provisions of *State Environmental Planning Policy (Affordable Rental Housing)* 2009 may apply.

# State Environmental Planning Policy (Concurrences) 2018

In February 2019, the NSW State Government introduced *State Environmental Planning Policy (Concurrences) 2018* that allows the Secretary of the Department of Planning, Industry and Environment (the Planning Secretary) to act on behalf of an approval body that requires concurrence under the following environmental planning instruments: *State Environmental Planning Policy (Infrastructure) 2007*, *State Environmental Planning Policy (Educational Establishments and Child Care Facilities (2017)*, and *State Environmental Planning Policy (Sydney Region Growth Centres (2006)*.

For more information go to: https://www.legislation.nsw.gov.au/#/view/EPI/2018/764

# **Draft Inner West Development Control Plan 2020**

The Draft Inner West Development Control Plan 2020 is being exhibited concurrently with the Draft Inner West Local Environmental Plan 2020 and applies to land.

#### Additional Information

# AUSTRALIAN NOISE EXPOSURE FORECAST (A.N.E.F.)

The subject land is below the 20 ANEF contour.

Refer to Australian Noise Exposure Forecast (ANEF) Map available on Sydney Airport's website (http://www.sydneyairport.com.au).

For more information please contact:

#### Airservices Australia

Noise Enquiry Lines

The national number rings at the nearest local noise enquiry office.

National Noise Enquiry Line: 1800 802 584

Head Office Address: Alan Woods Building 25 Constitution Avenue Canberra ACT 2601

Postal Address: GPO Box 367 Canberra ACT 2601

Phone: 02 6268 4111 or 1300 301 120

Fax: 02 6268 5683

ANEF information can be found under the Airservices Australia web site: http://www.airservicesaustralia.com

Page **11** of **12** 

# Information regarding outstanding notices and orders

For information regarding outstanding notices and orders a Certificate for outstanding notices or intention and/or an Order under section 735A of the *Local Government Act 1993* may be applied for at any of the Inner West Council's Service Centres in Ashfield, Leichhardt or Petersham.

# General Message on matters not able to be included in this Certificate

The s10.7 Certificate provides information relating to the land itself. Persons should make their own enquiries into external matters which may affect the enjoyment of the land such as development consents on adjacent land, Park Plans of Management etc.

#### **General Information**

The absence of any reference to a matter affecting the land shall not imply that the land is not affected by that matter not referred to in this certificate.

Information provided under section 10.7(2) is in accordance with the matters prescribed under schedule 4 of the *Environmental Planning and Assessment Regulation 2000* and is provided only to the extent that the Council has been notified by relevant departments or public authorities.

When advice in accordance with section 10.7(5) is requested, the Council is under no obligation to furnish any advice. If advice is provided Council draws your attention to section 10.7(6) and section 2 of schedule 6 of the *Environmental Planning and Assessment Act 1979* which have the effect that Council shall not incur any liability in respect of advice provided in good faith pursuant to section 10.7(5), including the furnishing of advice in respect of contaminated land.

Any enquiries regarding State Environmental Planning Policies should be directed to NSW Department of Planning, Industry and Environment.

Please contact Council's Strategic Planning section for further information about this Planning Certificate.

HARJEET ATWAL
SENIOR MANAGER PLANNING

Page **12** of **12** 



# **PLANNING CERTIFICATE**

# **UNDER SECTION 10.7 ENVIRONMENTAL PLANNING AND ASSESSMENT ACT, 1979**

Cert. No.: PCT/2021/3711

**Fee:** \$133.00

**Application Date:** 14 February 2021 **Issued Date:** 14 February 2021 **Applicant's Reference:** PRCUTS16

<b>Applican</b>	t	Owner (a	as recorded by Council)
Name:	Katie Miles	Name:	Mr H Lahood
Address:	Staff 7-15 Wetherill St LEICHHARDT NSW 2040		
Email:	katie.miles@innerwest.nsw.gov.au		
Phone:	InsertMobilePhoneHer		

Subject property address	Legal description
Street address: 618 Parramatta Roa NSW 2132	CROYDON Lot D DP 23631

# Information provided pursuant to Section 10.7(2) of the EP&A Act

In accordance with the requirements of section 10.7(2) of the *Environmental Planning and Assessment Act 1979*, the following prescribed matters relate to the land at the date of this certificate.

# 1. Names of relevant planning instruments and DCPs

In accordance with Section 1 (1) & (2) of Schedule 4 of the *Environmental Planning and Assessments Regulations 2000*, the following is a list of State Environmental Planning Policies (SEPPs) & proposed SEPPs that may apply to the carrying out of development on the land:

- State Environmental Planning Policy No.19 Bushland in Urban Areas
- State Environmental Planning Policy No. 21 Caravan Parks
- State Environmental Planning Policy No. 33 Hazardous and Offensive Development
- State Environmental Planning Policy No. 55 Remediation of Land
- State Environmental Planning Policy No. 64 Advertising and Signage
- State Environmental Planning Policy No. 65 Design Quality of Residential Apartment Development
- State Environmental Planning Policy No. 70 Affordable Housing (Revised Schemes)
- State Environmental Planning Policy (Affordable Rental Housing) 2009
- State Environmental Planning Policy (Building Sustainability Index: BASIX) 2004
- State Environmental Planning Policy (Educational Establishments and Child Care Facilities) 2017
- State Environmental Planning Policy (Exempt and Complying Development Codes) 2008
- State Environmental Planning Policy (Housing for Seniors or People with a Disability) 2004
- State Environmental Planning Policy (Infrastructure) 2007
- State Environmental Planning Policy (Mining, Petroleum Production and Extractive Industries) 2007
- State Environmental Planning Policy (State and Regional Development) 2011
- State Environmental Planning Policy (Miscellaneous Consent Provisions) 2007
- State Environmental Planning Policy (Vegetation in Non-Rural Areas) 2017
- State Environmental Planning Policy (Primary Production and Rural Development) 2019
- State Environmental Planning Policy (COVID-19 Response) 2020
- Sydney Regional Environmental Plan (Sydney Harbour Catchment) 2005
- Draft State Environmental Planning Policy (Environment) 2017
- Draft State Environmental Planning Policy (Remediation of Land) 2017
- Draft State Environmental Planning Policy (Short-term Rental Accommodation) 2019
- Draft Housing Diversity State Environmental Planning Policy 2020

Note: As part of improvements to simplify the State's planning system, as of 1 July 2009, regional environmental plans (REPs) are no longer part of the hierarchy of environmental planning instruments in NSW. All existing REPs are now deemed State environmental planning policies (SEPPs). Any enquiries regarding these State Planning Policies should be directed to the Department of Planning and Environment. Find contact details on the Department's website at <a href="http://www.planning.nsw.gov.au">http://www.planning.nsw.gov.au</a>

In accordance with Section 1 (1) of Schedule 4 of the *Environmental Planning and Assessments Regulations 2000*, the following Local Environmental Plan applies to the land:

Ashfield Local Environmental Plan 2013

In accordance with Section 1 (2) of Schedule 4 of the *Environmental Planning and Assessments Regulations 2000*, the following proposed Local Environmental Plan(s) applies to the land. The following proposed Local Environmental Plan has been the subject of community consultation or has been placed on public exhibition:

Draft Inner West Local Environment Plan 2020

In accordance with Section 1 (3) of Schedule 4 of the *Environmental Planning and Assessments Regulations 2000*, The following Development Control Plan applies to the land:

 Inner West Comprehensive Development Control Plan 2016 for Ashbury, Ashfield, Croydon, Croydon Park, Haberfield, Hurlstone Park and Summer Hill

Page **2** of **12** 

# 2. Zoning and land use under relevant environmental planning instruments referred to in clause 1 (other than a SEPP or proposed SEPP)

#### **Ashfield Local Environmental Plan 2013**

#### Zone B6 Enterprise Corridor

#### 1 Objectives of zone

- To promote businesses along main roads and to encourage a mix of compatible uses.
- To provide a range of employment uses (including business, office, retail and light industrial uses).
- To maintain the economic strength of centres by limiting retailing activity.

#### 2 Permitted without consent

Home occupations

#### 3 Permitted with consent

Business identification signs; Business premises; Community facilities; Garden centres; Hardware and building supplies; Hotel or motel accommodation; Kiosks; Landscaping material supplies; Light industries; Markets; Oyster aquaculture; Passenger transport facilities; Plant nurseries; Pubs; Roads; Shops; Specialised retail premises; Tankbased aquaculture; Timber yards; Vehicle sales or hire premises; Warehouse or distribution centres; Water recycling facilities; Any other development not specified in item 2 or 4

#### 4 Prohibited

Agriculture; Air transport facilities; Airstrips; Animal boarding or training establishments; Biosolids treatment facilities; Boat launching ramps; Boat sheds; Camping grounds; Caravan parks; Cemeteries; Charter and tourism boating facilities; Correctional centres; Crematoria; Depots; Eco-tourist facilities; Electricity generating works; Environmental facilities; Exhibition homes; Exhibition villages; Extractive industries; Farm buildings; Forestry; Freight transport facilities; Heavy industrial storage establishments; Helipads; Highway service centres; Home occupations (sex services); Industries; Jetties; Marinas; Mooring pens; Moorings; Open cut mining; Pond-based aquaculture; Recreation facilities (major); Residential accommodation; Resource recovery facilities; Restricted premises; Retail premises; Rural industries; Sewage treatment plants; Sex services premises; Signage; Transport depots; Truck depots; Vehicle body repair workshops; Waste disposal facilities; Water recreation structures; Water supply systems

#### **Draft Inner West Local Environmental Plan 2020**

#### **Proposed Zone B6 Business Park**

#### 1 Objectives of zone

- To promote businesses along main roads and to encourage a mix of compatible uses.
- To provide a range of employment uses (including business, office, retail and light industrial uses).
- To maintain the economic strength of centres by limiting retailing activity.
- To encourage urban services and other development types requiring large floor areas.
- To enhance the visual appearance of the area by ensuring new development achieves high architectural, urban design and landscape standards.

## 2 Permitted without consent

Home occupations

#### 3 Permitted with consent

Business premises; Community facilities; Entertainment facilities; Food and drink premises; Garden centres; Hardware and building supplies; Hotel or motel accommodation; Industrial retail outlets; Kiosks; Landscaping material supplies; Light industries; Markets; Neighbourhood shops; Office premises; Oyster aquaculture; Passenger transport facilities; Plant nurseries; Pubs; Registered Clubs; Resource recovery facilities; Roads; Self storage units; Service stations; Specialised retail premises; Tank-based aquaculture; Vehicle sales or hire premises; Warehouse or distribution centres; Wharf or boating facilities; Any other development not specified in item 2 or 4

#### 4 Prohibited

Agriculture; Air transport facilities; Airstrips; Biosolids treatment facilities: Boat launching ramps; Boat sheds; Camping grounds; Caravan parks; Cellar door premises; Cemeteries; Charter and tourism boating facilities; Commercial premises; Correctional centres; Eco-tourist facilities; Electricity generating works; Environmental facilities; Exhibition homes; Exhibition villages; Extractive industries; Farm buildings; Forestry; Freight transport facilities; Heavy industries; Heavy industries; Helipads; Highway service centres; Home occupations (Sex Services); Industries; Jetties; Marinas; Mooring pens; Moorings; Open cut mining; Pond-based aquaculture; Port facilities; Recreation facilities (major); Residential accommodation; Resource Recovery facilities; Restricted premises; Retail

Page **3** of **12** 

# 2. Zoning and land use under relevant environmental planning instruments referred to in clause 1 (other than a SEPP or proposed SEPP)

premises; Road side stalls; Rural industries; Rural supplies; Sewage treatment plants; Storage premises; Tourist and visitor accommodation; Transport depots; Truck depots; Waste disposal facilities; Water recreation structures; Water supply systems

Whether any development standards applying to the land fix minimum land dimensions for the erection of a dwelling-house on the land, and if so, the minimum land dimensions so fixed: **NO** 

Whether the land includes or comprises critical habitat: NO

Whether the land is in a conservation area (however described): NO

Whether an item of environmental heritage (however described) is situation on the land: NO

# 2A. Zoning and land use under State Environmental Planning Policy (Sydney Region Growth Centres) 2006

The land IS NOT land to which State Environmental Planning Policy (Sydney Region Growth Centres) 2006 applies.

Note: In accordance with 2A of Schedule 4 of the *Environmental Planning and Assessment Regulation 2000*, *State Environmental Planning Policy (Sydney Region Growth Centres) 2006* **DOES NOT** apply to any land in the Inner West Council.

Page **4** of **12** 

# 3. Complying Development - State Environmental Planning Policy (Exempt and Complying Development Codes) 2008

#### **Housing Code**

#### YES

Complying Development under State Environmental Planning Policy (Exempt and Complying Development Codes) 2008 may be carried out on this land subject to an assessment of compliance with the requirements of the SEPP.

#### **Inland Code**

NO, the Inland Code does not apply to land within the Inner West Local Government Area.

#### Low Rise Medium Density Housing Code

#### YES

Complying Development under State Environmental Planning Policy (Exempt and Complying Development Codes) 2008 may be carried out on this land subject to an assessment of compliance with the requirements of the SEPP.

#### **Rural Housing Code**

NO, the Rural Housing Code does not apply to land within the Inner West Local Government Area.

#### **Greenfield Housing Code**

NO, the Greenfield Housing Code does not apply to land within the Inner West Local Government Area.

#### Commercial and Industrial (New Buildings and Additions) Code

#### YES

Complying Development under State Environmental Planning Policy (Exempt and Complying Development Codes) 2008 may be carried out on this land subject to an assessment of compliance with the requirements of the SEPP.

#### **Housing Alterations Code**

#### YES

Complying Development under State Environmental Planning Policy (Exempt and Complying Development Codes) 2008 may be carried out on this land subject to an assessment of compliance with the requirements of the SEPP.

#### **General Development Code**

#### YES

Complying Development under State Environmental Planning Policy (Exempt and Complying Development Codes) 2008 may be carried out on this land subject to an assessment of compliance with the requirements of the SEPP.

#### Commercial and Industrial Alterations Code

#### YES

Complying Development under State Environmental Planning Policy (Exempt and Complying Development Codes) 2008 may be carried out on this land subject to an assessment of compliance with the requirements of the SEPP.

#### **Container Recycling Code**

#### YES

Complying Development under State Environmental Planning Policy (Exempt and Complying Development Codes) 2008 may be carried out on this land subject to an assessment of compliance with the requirements of the SEPP.

#### **Subdivisions Code**

#### YES

Complying Development under State Environmental Planning Policy (Exempt and Complying Development Codes) 2008 may be carried out on this land subject to an assessment of compliance with the requirements of the SEPP.

Page **5** of **12** 

# **Demolition Code**


#### YES

Complying Development under *State Environmental Planning Policy (Exempt and Complying Development Codes) 2008* may be carried out on this land subject to an assessment of compliance with the requirements of the SEPP.

# **Fire Safety Code**

#### YES

Complying Development under State Environmental Planning Policy (Exempt and Complying Development Codes) 2008 may be carried out on this land subject to an assessment of compliance with the requirements of the SEPP.



# 4B Annual charges under Local Government Act 1993 for coastal protection services that relate to existing coastal protection works

Whether the owner (or any previous owner) of the land has consented in writing to the land being subject to annual charges under section 496B of the *Local Government Act 1993* for coastal protection services that relate to existing coastal protection works (within the meaning of section 553B of that Act).

The land IS NOT subject to any annual charges under Section 496B of the Local Government Act 1993.

**Note.** "Existing coastal protection works" are works to reduce the impact of coastal hazards on land (such as seawalls, revetments, groynes and beach nourishment) that existed before the commencement of section 553B of the *Local Government Act 1993*.

#### 5. Mine subsidence

Whether or not the land is proclaimed to be a mine subsidence district within the meaning of the Coal Mine Compensation Act 2017: NO

# 6. Road widening and road realignment

Whether or not the land is affected by any road widening or road realignment under:

- (a) Division 2 of Part 3 of the Roads Act 1993, or
- (b) any environmental planning instrument, or
- (c) any resolution of the council.

The land IS NOT affected by a road widening or road realignment.

<ul><li>(a) Whether or not the land is affect because of the likelihood of:</li></ul>	ted by a policy adopted by the Council that restricts the development of the land
Land Slip	NO
Bushfire	NO
Tidal Inundation	NO
Subsidence	NO
Acid Sulphate Soils	NO
the express purpose of its adop	YES. Council has adopted a policy which may restrict the development of the land if the potential for the risk of land contamination exists. This policy is the Comprehensive Inner West DCP 2016 for Ashbury, Ashfield, Croydon, Croydon Park, Haberfield, Hurlstone Park and Summer Hill refer to Section A14 Contaminated Land in Ashfield. Persons relying on this certificate should refer to this Development Control Plan to satisfy themselves that the land is suitable for the intended use.  Setted by a policy adopted by any other public authority and notified to the Council for botton by that authority being referred to in planning certificates issued by the Council for the land because of the likelihood of:
Land Slip	NO
Bushfire	NO
Tidal Inundation	NO
Subsidence	NO
Acid Sulphate Soils	NO
Any Other Risk (Other than Flooding)	NO

# 7A. Flood related development controls information

Page **7** of **12** 

(1) Whether or not development on the land or part of the land for the purposes of dwelling houses, dual occupancies, multi dwelling housing or residential flat buildings (not including development for the purposes of group homes or seniors housing) is subject to flood related development controls:

#### NO.

(2) Whether or not development on the land or part of the land for any other purpose is subject to flood related development controls:

#### NO.

(3) Words and expressions in this clause have the same meanings as in the instrument set out in the Schedule to the Standard Instrument (Local Environmental Plans) Order 2006.

# 8. Land reserved for acquisition

Whether or not any environmental planning instrument or proposed environmental planning instrument referred to in Item 1 makes provision in relation to the acquisition of the land by a public authority, as referred to in section 3.15 of the Act:

The land **IS NOT** reserved, in part or whole, for acquisition by a public authority, as referred to in section 3.15 of the *Environmental Planning and Assessment Act 1979*.

# 9. Contributions plans

The name of each contributions plan applying to the land:

Ashfield Section 94 and Ashfield Section 94A Contributions Plans

Note: The former Section 94 and 94A Development Contributions Plans are now known as Section 7.11 and Section 7.12 Local Infrastructure Contribution Plans under the *Environmental Planning and Assessment Act 1979*.

# 9A. Biodiversity certified land

If the land is biodiversity certified land (within the meaning of Part 8 of the *Biodiversity Conservation Act 2016*) a statement to that effect.

The land IS NOT biodiversity certified land as defined under Part 8 of the Biodiversity Conservation Act 2016.

Note: Biodiversity certified land includes land certified under Part 7AA of the *Threatened Species Conservation Act 1995* that is taken to be certified under Part 8 of the *Biodiversity Conservation Act 2016*.

# 10. Biodiversity stewardship sites

If the land is a biodiversity stewardship site under a biodiversity stewardship agreement under Part 5 of the *Biodiversity Conservation Act 2016*, a statement to that effect (but only if the council has been notified of the existence of the agreement by the Chief Executive of the Office of Environment and Heritage).

The land **IS NOT** biodiversity stewardship site under a biodiversity stewardship agreement under Part 5 of the *Biodiversity Conservation Act 2016*.

Note: Biodiversity stewardship agreements include biobanking agreements under Part 7A of the *Threatened Species Conservation Act 1995* that are taken to be biodiversity stewardship agreements under Part 5 of the *Biodiversity Conservation Act 2016*.

# 10A. Native vegetation clearing set asides

If the land contains a set aside area under section 60ZC of the *Local Land Services Act 2013*, a statement to that effect (but only if the council has been notified of the existence of the set aside area by Local Land Services or it is registered in the public register under that section).

There are NO set asides areas on the land under section 60ZC of the Local Land Services Act 2013.

Page **8** of **12** 

# 11. Bush fire prone land

If any of the land is bush fire prone land (as defined in section 4.14 of the Act), a statement that all or, as the case may be, some of the land is bush fire prone land.

The land IS NOT bush fire prone land as defined under the Environmental Planning and Assessment Act, 1979.

# 12. Property vegetation plans

If the land is land to which a property vegetation plan under the *Native Vegetation Act 2003* applies, a statement to that effect (but only if the council has been notified of the existence of the plan by the person or body that approved the plan under that Act).

The land DOES NOT have an applicable property vegetation plan under the Native Vegetation Act 2003.

# 13. Orders under Tree (Disputes Between Neighbours) Act 2006

Whether an order has been made under the *Trees (Disputes Between Neighbours) Act 2006* to carry out work in relation to a tree on the land (but only if the Council has been notified of the order):

An order HAS NOT been made under the Trees (Disputes Between Neighbours) Act 2006.

#### 14. Directions under Part 3A

If there is a direction by the Minister in force under section 75P (2) (c1) of the Act that a provision of an environmental planning instrument prohibiting or restricting the carrying out of a project or a stage of a project on the land under Part 4 of the Act does not have effect, a statement to that effect identifying the provision that does not have effect.

There **IS NOT** a direction by the Minister in force under section 75P (2) (c1) of the *Environmental Planning and Assessment Act 1979* that a provision of an environmental planning instrument prohibiting or restricting the carrying out of a project or a stage of a project on the land under Part 4 of the Act does not have effect.

Note: Developments may no longer be lodged under Part 3A of the Act and must now be processed via the State Significant pathways of Part 4.7 for State Significant Development and Part 5.2 for State Significant Infrastructure.

# 15. Site compatibility certificates and conditions for seniors housing

State Environmental Planning Policy (Housing for Seniors or People with a Disability) 2004 DOES apply to this land.

There **IS NOT** a current site compatibility (of which the Council is aware), issued under clause 25 of *State Environmental Planning Policy (Housing for Seniors or People with a Disability) 2004* in respect of proposed development on the land.

# 16. Site compatibility certificates for infrastructure, schools or TAFE establishments

There **IS NOT** a valid site compatibility certificate (of which Council is aware) issued under clause 19 of *State Environmental Planning Policy (Infrastructure)* 2007 in respect of proposed development on the land.

There **IS NOT** a valid site compatibility certificate (of which Council is aware) issued under clause 15 of *State Environmental Planning Policy (Educational Establishments and Child Care Facilities) 2017* in respect of proposed development on the land.

# 17. Site compatibility certificates for affordable rental housing

There **IS NOT** a valid site compatibility certificate (of which the Council is aware), issued under clause 37 of *State Environmental Planning Policy (Affordable Rental Housing) 2009* in respect of proposed development on the land.

## 18. Paper subdivision information

- (1) There **IS NOT** any development plan adopted by a relevant authority that applies to the land or that is proposed to be subject to a consent ballot.
- (2) There IS NOT any subdivision order that applies to the land.
- (3) Words and expressions used in this clause have the same meaning as they have in Part 16C of the *Environmental Planning and Assessment Regulation 2000*.

Page **9** of **12** 

#### 19. Site verification certificates

A statement of whether there is a current site verification certificate, of which council is aware, in respect of the land and, if there is a certificate, the statement is to include:

a) the matter certified by the certificate, and

**Note:** A site verification certificate sets out the Director-General's opinion as to whether the land concerned is or is not biophysical strategic agricultural land or critical industry cluster land – see Division 3 of Part 4AA of the *State Environmental Planning Policy (Mining, Petroleum Production and Extractive Industries) 2007.* 

- a) the date on which the certificate ceases to be current (if any), and
- b) that a copy may be obtained from the head office of the Department

There IS NOT a current site verification certificate, of which the Council is aware, in respect of the land.

#### 20. Loose-fill asbestos insulation

If the land includes any residential premises (within the meaning of Division 1A of Part 8 of the *Home Building Act 1989*) that are listed on the register that is required to be maintained under that Division, a statement to that effect.

Council **IS NOT** aware of whether the land includes residential premises listed on the register maintained under Division 1A of Part 8 of the *Home Building Act 1989*).

# 21. Affected building notices and building product rectification orders

(1) A statement of whether there is any affected building notice of which the council is aware that is in force in respect of the land.

NO

- (2) A statement of:
  - a. Whether there is any building rectification order of which the council is aware that is in force in respect of the land and has not been fully complied with:
  - Whether any notice of intention to make a building product rectification order of which the council is aware has been given in respect of the land and is outstanding:
     NO
- (3) In this clause:

Affected building notice has the same meaning as in part 4 of the Building Products (Safety) Act 2017.

Building product rectification order has the same meaning as in the Building Products (Safety) Act 2017.

**Note.** the following matters are prescribed by section 59 (2) of the *Contaminated Land Management Act 1997* as additional matters to be specified in a planning certificate:

(a) that the land to which the certificate relates is significantly contaminated land within the meaning of that Act – if the land (or part of the land) is significantly contaminated land at the date when the certificate is issued,

#### NO

(b) that the land to which the certificate relates is subject to a management order within the meaning of the Act – if it is subject to such an order at the date when the certificate issued,

#### NO

(c) that the land to which the certificate relates is the subject of an approved voluntary management proposal within the meaning of the Act – if it is the subject of such an approved proposal at the date when the certificate is issued,

#### NC

(d) that the land to which the certificate relates is subject to an ongoing maintenance order within the meaning of the Act – if it is subject to such an order at the date when the certificate is issued,

#### NO

(e) that the that the land to which the certificate relates is the subject of a site audit statement within the meaning of the Act - if a copy of such a statement has been provided at any time to the local authority issuing the certificate.

#### NO

Page **10** of **12** 

# THE FOLLOWING INFORMATION IS PROVIDED PURSUANT TO SECTION 10.7(5) OF THE ENVIRONMENTAL PLANNING AND ASSESSMENT ACT, 1979.

# **Boarding House**

This property is **NOT** registered with Council as a boarding house. Nevertheless the provisions of *State Environmental Planning Policy (Affordable Rental Housing)* 2009 may apply.

# State Environmental Planning Policy (Concurrences) 2018

In February 2019, the NSW State Government introduced *State Environmental Planning Policy (Concurrences) 2018* that allows the Secretary of the Department of Planning, Industry and Environment (the Planning Secretary) to act on behalf of an approval body that requires concurrence under the following environmental planning instruments: *State Environmental Planning Policy (Infrastructure) 2007, State Environmental Planning Policy (Educational Establishments and Child Care Facilities (2017), and <i>State Environmental Planning Policy (Sydney Region Growth Centres (2006).* 

For more information go to: https://www.legislation.nsw.gov.au/#/view/EPI/2018/764

# **Draft Inner West Development Control Plan 2020**

The Draft Inner West Development Control Plan 2020 is being exhibited concurrently with the Draft Inner West Local Environmental Plan 2020 and applies to land.

#### **Additional Information**

# AUSTRALIAN NOISE EXPOSURE FORECAST (A.N.E.F.)

The subject land is below the 20 ANEF contour.

Refer to Australian Noise Exposure Forecast (ANEF) Map available on Sydney Airport's website (http://www.sydneyairport.com.au).

For more information please contact:

#### Airservices Australia

Noise Enquiry Lines

The national number rings at the nearest local noise enquiry office.

National Noise Enquiry Line: 1800 802 584

Head Office Address: Alan Woods Building 25 Constitution Avenue Canberra ACT 2601

Postal Address: GPO Box 367 Canberra ACT 2601

Phone: 02 6268 4111 or 1300 301 120

Fax: 02 6268 5683

ANEF information can be found under the Airservices Australia web site: http://www.airservicesaustralia.com

Page **11** of **12** 

# Information regarding outstanding notices and orders

For information regarding outstanding notices and orders a Certificate for outstanding notices or intention and/or an Order under section 735A of the *Local Government Act 1993* may be applied for at any of the Inner West Council's Service Centres in Ashfield, Leichhardt or Petersham.

# General Message on matters not able to be included in this Certificate

The s10.7 Certificate provides information relating to the land itself. Persons should make their own enquiries into external matters which may affect the enjoyment of the land such as development consents on adjacent land, Park Plans of Management etc.

#### **General Information**

The absence of any reference to a matter affecting the land shall not imply that the land is not affected by that matter not referred to in this certificate.

Information provided under section 10.7(2) is in accordance with the matters prescribed under schedule 4 of the *Environmental Planning and Assessment Regulation 2000* and is provided only to the extent that the Council has been notified by relevant departments or public authorities.

When advice in accordance with section 10.7(5) is requested, the Council is under no obligation to furnish any advice. If advice is provided Council draws your attention to section 10.7(6) and section 2 of schedule 6 of the *Environmental Planning and Assessment Act 1979* which have the effect that Council shall not incur any liability in respect of advice provided in good faith pursuant to section 10.7(5), including the furnishing of advice in respect of contaminated land.

Any enquiries regarding State Environmental Planning Policies should be directed to NSW Department of Planning, Industry and Environment.

Please contact Council's Strategic Planning section for further information about this Planning Certificate.

HARJEET ATWAL SENIOR MANAGER PLANNING

Page **12** of **12** 

# CUMBERLAND COUNTY PLANNING SCHEME ORDINANCE

CONSENT

File No. 75/285/65732

1637 Permit No.

Date

# APPLICANT'S FULL NAME & ADDRESS

ROBERT ALLAN and ROBIN ELIZABETH OLIVER, 593 PARRAMATTA ROAD. GROYDON. N.S.W. 2132.

# PROPERTY:

616 PARRAMATTA ROAD, CROYDON.

LOT C, D.P. 23631 DIMENSIONS  $6.07m \times 41.15m$ .

# APPROVAL:-

The Council of the Municipality of Ashfield as the responsible authority hereby permits The use of the shop as a newsagency.

CONDITIONS (IF ANY): NIL

IMPORTANT:

(a) All statements and limitations contained or implied in the Development Application, and/or covering letters referred to therein, unless amended are to be regarded as conditions of approval whether or not specifically or partly listed as separate conditions of approval on the consent.

(b) Any plans whether sketch plans or detailed plans, accompanying Development Applications are not to be regarded as considered or approved in detail with respect to any consent issued; and subsequent plans and specifications submitted as a building application are required to comply with the Act, the Ordinances and any code or requirement of Council at the time of determination.

N.B. This approval does not relieve the applicant of the obligation to obtain any other approval required under the Local Government Act, 1919, and Ordinances (including the submission to and approval by the Council of a Building Application, plans and specifications complying with the Local Government Act and Ordinances, and the Council's requirements), or any other Act. The building line fixed by the Council must be observed.

128 porte

TOWN CLERK

# LOCAL GOVERNMENT (AMENDMENT) ACT, 1951 CUMBERLAND COUNTY PLANNING SCHEME ORDINANCE

File No. 75/285/62094

Permit No. 1607

Date 19 May 1975

# CONSENT

# APPLICANT'S FULL NAME & ADDRESS

DOUGLAS TREVOR BERRYMAN, 173 Arundel Street, GLEBE, N.S.W. 2037

# PROPERTY:

618 PARRAMATTA ROAD, CROYDON Lot D, Deposited Plan 23631 Dimensions 6.25/6.1 x 41.15 Metres

# APPROVAL:-

The Council of the Municipality of Ashfield as the responsible authority hereby permits

the use of the shop for the buying and selling of Antiques and second-hand goods.

# **CONDITIONS (IF ANY):**

(1) The use for the sale of Antiques must be restricted to the existing shop area.

NOTE: IVIOLIANI:

(a) All statements and limitations contained or implied in the Development Application, and/or covering letters referred to therein, unless amended are to be regarded as conditions of approval whether or not specifically or partly listed as separate conditions of approval on the consent.

(b) Any plans whether sketch plans or detailed plans, accompanying Development Applications are not to be regarded as considered or approved

(b) Any plans whether sketch plans or detailed plans, accompanying Development Applications are not to be regarded as considered or approved in detail with respect to any consent issued, and subsequent plans and specifications submitted as a building application are required to comply with the Act, the Ordinances and any code or requirement of Council at the time of determination.

N.B. This approval does not relieve the applicant of the obligation to obtain any other approval required under the Local Government Act, 1919, and Ordinances (including the submission to and approval by the Council of a Building Application, plans and specifications complying with the Local Government Act and Ordinances, and the Council's requirements), or any other Act.

The building line fixed by the Council must be observed.

Document Set ID: 34991326 Version: 1, Version Date: 15/06/2021 White

# **COMPLYING DEVELOPMENT CERTIFICATE**

ENVIRONMENTAL PLANNING AND ASSESSMENT ACT, 1979
ASHFIELD LOCAL ENVIRONMENTAL PLAN, 1985 (AMENDMENT NO. 89)
(SECTION 86)

Certificate No. 16.2015.11.1

Date of Determination 09/01/2015 Lapse Date: 08/01/2020

Dix Gardner Pty Ltd Level 4 155 Castlereagh Street SYDNEY NSW 2000

PREMISES: 618 Parramatta Road CROYDON

LOT: D DP: 23631

BUILDING CLASSIFICATION: 5 ,5

**APPROVAL:** 

The Council of the Municipality of Ashfield, as the responsible authority, hereby consents to:

Commercial Development (Offices) and Commercial Fitout (Offices)

# **CONDITIONS:**

#### Approved plans stamped by Council

The development must be carried out only in accordance with the plans and specifications set out on drawing numbers <insert drawing numbers> prepared by <insert architect/draftsman> and date stamped by Council <insert date> and any supporting documentation received with the application, except as amended by the conditions specified hereunder.

#### Before you begin work

- 1 Two days before any site works, building or demolition begins, the applicant must:
  - (a) inform the adjoining owners in writing that work will commence, and
  - (b) forward to Council a notice of the appointment of the principal certifying Authority and of intention to commence the erection of a building or subdivision work.

The notice forwarded to Council must contain the following information and be in the form (if any) approved by the Council:

- (a) the name and address of the person by whom the notice is being given, and
- (b) a description of the land on which the work is to be carried out.
- (c) the address of the land on which the work is to be carried out,
- (d) the registered number and date of issue of the relevant complying development certificate, and
- (e) the name and address of the principal certifying authority, and
- (f) if the principal certifying authority is an accredited certifier:

Per Manager R				 
wanader R	equiatory	Servic	es	

- (i) his or her accreditation number, and
- (ii) the name of the accreditation body by which he or she is accredited, and
- (iii) a statement signed by the accredited certifier to the effect that he or she consents to being appointed as principal certifying authority.
- 2 Before any site works, building or demolition begins, the applicant must:
  - (a) notify the Council of the name, address, phone number and licence number of the builder, and
  - (b) erect a sign at the front of the property with the builder's name, licence number, site address and the number given by the Council to the application for the complying development certificate, and
  - (c) provide for access to an on-site toilet, and
  - (d) protect and support any neighbouring buildings, and
  - (e) protect any public place from obstruction, inconvenience or damage due to the carrying out of the development, and
  - (f) prevent any substance from falling onto any public place, and
  - (g) have obtained a certificate of compliance, if required, from Sydney Water Corporation Ltd. and
  - (h) comply with any other conditions prescribed by the *Environmental Planning and Assessment Regulation 2000.*

This item does not impose a requirement on an applicant if it is complied with by the builder.

# Site management

- Run-off and erosion controls must be implemented to prevent soil erosion, water pollution or the discharge of loose sediment on surrounding land, as follows:
  - (a) divert uncontaminated run-off around cleared or disturbed areas,
  - (b) erect a silt fence to prevent debris escaping into drainage systems or waterways,
  - (c) prevent tracking of sediment by vehicles onto roads,
  - (d) stockpile topsoil, excavated material, construction and landscaping supplies and debris within the site.
- 4 Removal or disturbance of vegetation and topsoil must be confined to within 3 metres of the proposed building.

#### **Drainage**

- The land surrounding any structure must be graded to divert surface water to the street, and must be clear of existing and proposed structures and adjoining premises.
- If the water falls to the rear of the property, it must be collected and drained via a gravity system to a Council stormwater line or disposed of in a manner consistent with the Council's Soil and Water Management Policy.

#### Inspections during construction

- The applicant must notify either the Council or an accredited certifier at least 48 hours in advance in writing, by fax or by phone to inspect the following:
  - (a) erosion controls, site works and site set out, before building starts,
  - (b) placement of piers or foundation before placing footings,
  - (c) steel reinforcing before pouring concrete,
  - (d) framework of structure before lining or cladding is fixed,
  - (e) stormwater drainage and on-site detention before backfilling,

Per	
Manager Regulatory Services	

- (f) wet areas treated before lining or tiling,
- (g) final inspection prior to occupation or use.

#### Hours of work

Any building work must be carried out between 7.00am and 6.00pm Monday to Friday and 8.00am to 5.00pm Saturdays, but not on Sundays or public holidays.

#### Survey certificate

- 9 For all:
  - (i) non-residential development; or
  - (ii) Class 10a & 10b buildings less than 450mm from the boundary; or
  - (iii) Class 1a & 1b buildings less than 1500mm from the boundary,

(excluding internal works), a survey certificate must be given to the principal certifying authority at the following stages:

- (a) on completion of floor slab framework before concrete is poured, detailing the location of the structure to the boundaries, and
- (b) at completion of the lowest floor, confirming that levels are in accordance with the certificate. (Levels must relate to the datum on the certificate.)

#### Site access

- Driveways are to be a minimum of 500 mm clear of all drainage structures on the kerb and gutter and are not to interfere with the existing public utility infrastructure, including Council drainage structures, unless prior approval is obtained from the relevant authority.
- 11 Driveways are to be a minimum of 6 metres from a road intersection.
- Driveways are to be constructed in accordance with any relevant requirements of AS 2890.1 1986. Second Edition 1993, with appropriate transition zones.

#### Occupation certificate

Unless it is a Class 1a, 1b, 10a or 10b building, the building is not to be occupied before issue of an occupation certificate.

#### Notes:

#### Builders Insurance

The builder or person who does the residential building work must comply with the applicable requirements of Part 6 of the *Home Building Act 1989*, whereby a person must not contract to do any residential building work unless a contract of insurance that complies with this Act is in force in relation to the proposed work. It is the responsibility of the builder or person who is to do the work to satisfy Council that they have so complied.

Per.....

Manager Regulatory Services

# Construction Industry Long Service Levy

It is the responsibility of the builder of person who does building work to satisfy Council or accredited certifier under Section 85 (10A) of the *Environmental Planning and Assessment Act 1979* that any long service levy (or instalment of a levy) payable under the Building and Construction Industry Long Service Payments Act 1986 has been paid.

#### SECTIONS 86A OF THE ENVIRONMENTAL PLANNING & ASSESSMENT ACT, 1979

Under the provisions of Section 86A(2), a complying development certificate lapses 5 (five) years after the date endorsed on the certificate.

00000

Per.....

Manager Regulatory Services

Contact: Phone:

Dix Gardner Pty Ltd Level 4 155 Castlereagh Street SYDNEY NSW 2000

Dear Dix Gardner Pty Ltd

Complying Development Certificate 16.2015.11.1 Premises: 618 Parramatta Road CROYDON

The Complying Development (CD) Certificate for the above premises has been approved 0and is awaiting collection at the Customer Service Centre.

Work **cannot commence** until the following matters are satisfied and the CD Certificate has been collected from Council.

- 1. Compliance with Part 6 of the Home Building Act, 1989. Provide to Council a copy of either the Builder's Indemnity Insurance OR copy of the Owner/Builder Permit.
- 2. Compliance with Section 109F Environmental Planning and Assessment Act, 1979. All building works in excess of \$25,000 are subject to the payment of a Long Service Levy at the rate of 0.35% \$.
- 3. Council is selected as the Principal Certifying Authority (PCA). Inspections will be required and must be paid for in advance.

#### Total cost of inspections = \$

4. Damage Deposit of \$ to be submitted covering repair and/or replacement of adjoining footpath, road shoulder, road pavement, kerbing and guttering.

Refer to Consent Condition for requirements when lodging the Damage Deposit in the form of a **Bank Guarantee**.

Please present this letter at Council's Customer Service Centre to collect certificate/plans. You will be given a blue site notice stating that Council is the Principal Certifying Authority and this should be erected in a prominent position on the site.

Yours faithfully

File for Manager Regulatory Services

# Appendix F

Site Photographs



Photograph 1: 616 Parramatta road shopfront (currently vacant)



Photograph 2: Rear garages of premises 616-618 Parramatta Road



Site Photographs		PROJECT:	200501.00
Prelimin	ary Site Investigation	PLATE No:	1
616-618 Parramatta Road, Croydon		REV:	0
CLIENT	Inner West Council	DATE	5/03/2021



Photo 3: 618 Parramatta Road shopfront

Douglas Partners  Geotechnics   Environment   Groundwater
---

Site Photographs		PROJECT:	200501.00
Prelimin	ary Site Investigation	PLATE No:	2
616-618 Parramatta Road, Croydon		REV:	0
CLIENT	Inner West Council	DATE	5/03/2021

# Appendix G

Risk Matrix



# Appendix G

# **Risk Rating Matrix**

The overall risk rating for the site has been determined by using the approach outlined in Tables G1 and G2 below. The risk matrix is based on:

- Probability of occurrence of each potential area of environmental concern (AEC), and/or contamination resulting from the potential AEC, based on the desktop site history and characterisation review, and
- Consequences of the AEC and / or contamination resulting from the AEC, which have been
  estimated based on the contaminant type(s), likely impacted media, contaminant migration
  potential and prior project experience for similar sites. For the purpose of the risk rating, the
  contamination affects on human health and ecology have not been considered.

The risk rating is calculated using the formula: Risk Rating = Probability x Consequence. The final risk rating for the site has then been given by the maximum risk rating of all AECs. If contamination has already occurred, the risk rating is considered high irrespective of probability and consequence.

Table G1: Qualitative Probabilities and Consequences

Item	Description	Value
	AEC / contamination unlikely to occur	1
Probability	AEC / contamination may occur	2
Probability	AEC / contamination likely to occur	3
	AEC / contamination will occur	4
	Minimal impact not felt at source	1
	Impact limited to soil, and localised	2
	Widespread soil impact	3
Consequence	Impacts on multiple media (soil, groundwater, and soil vapour) but limited to site boundary	4
	Impacts on multiple media (soil, groundwater, and soil vapour) beyond the site boundary	5

Table G2: Risk Matrix

		Consequence				
		1	2	3	4	5
Probability	1	1	2	3	4	5
	2	2	4	6	8	10
	3	3	6	9	12	15
	4	4	8	12	16	20
Risk 1-6=		Low				
Risk 7-12=		Medium	≥9 = medium-high risk			
Risk 13-20=		High				

# **Douglas Partners Pty Ltd**